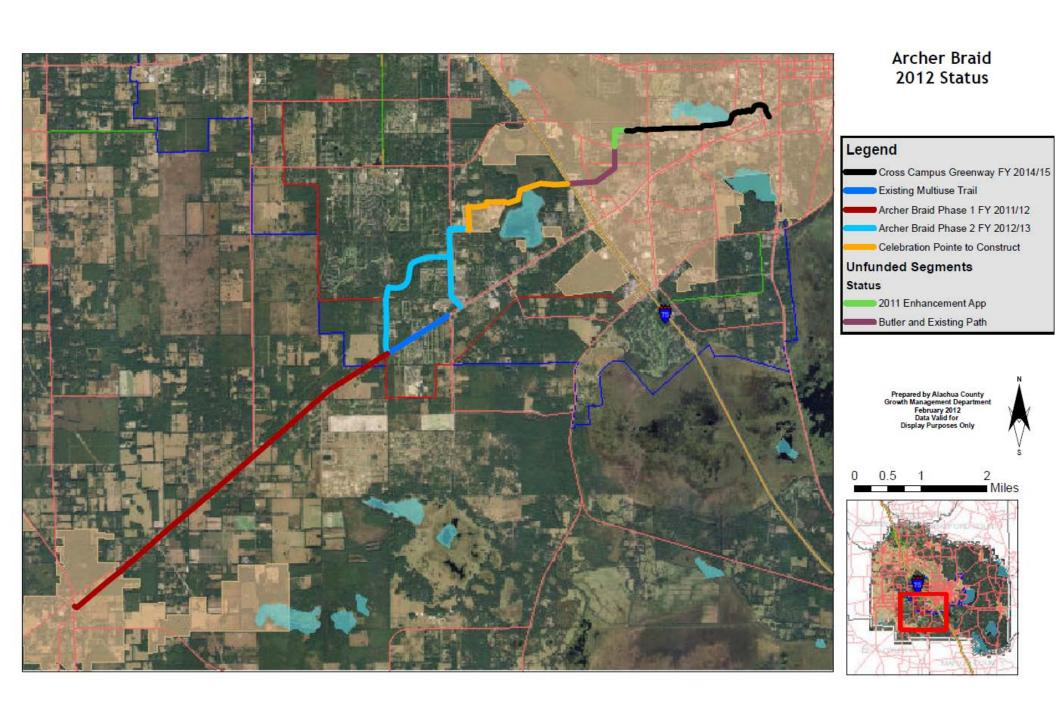
EXHIBIT 1

Archer Braid Trail

Phase 2: 60% Design Plans TAC/CAC/BPAB January 23-24th, 2013





SW 91st Street Segment

Archer Road to SW 46th Blvd



Existing Conditions – SW 91st Street

- ▶ 100′ Right-of-Way
- No Sidewalks Or Pathway Within Right-of-Way
- Drainage Swales Both Sides Except At SW 46th Blvd.
- Raised Median/ Curb And Gutter At SW 46th Blvd.
- Vegetation And Trees To Back Of Swale
- Minor Utilities



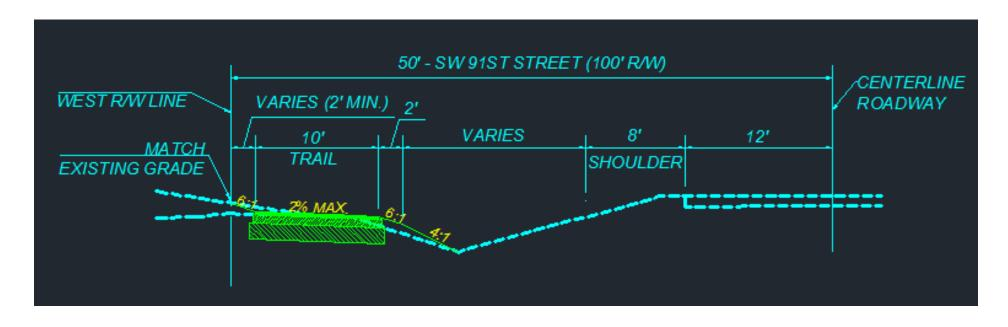


Proposed Alignment – SW 91st Street

- Trail To Be Located On West Side of Roadway
- Trail To Be Located Near West R/W Line
- Most Of The Trail Located 2' Off West R/W Line
- Exceptions:
 - 10' +/- Off Pavement Edge Along Retention Area
 - Beyond Stop Bar At Intersections



Proposed Typical – SW 91st Street





▶ SW 65th Avenue

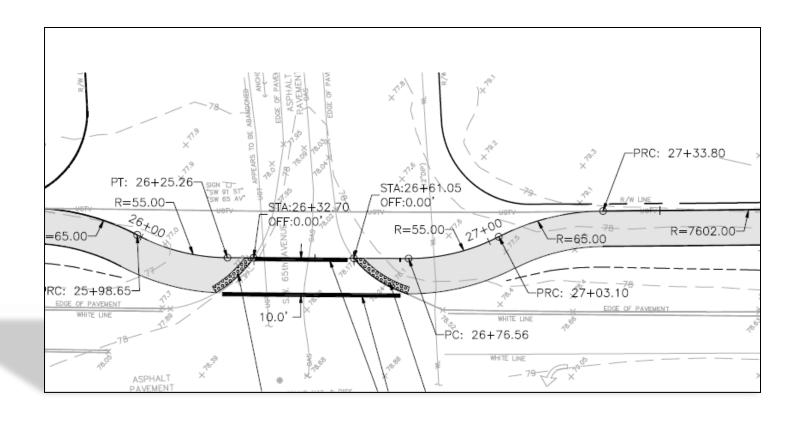
Beyond Stop Bar

Increase Visibility





▶ SW 65th Avenue Intersection

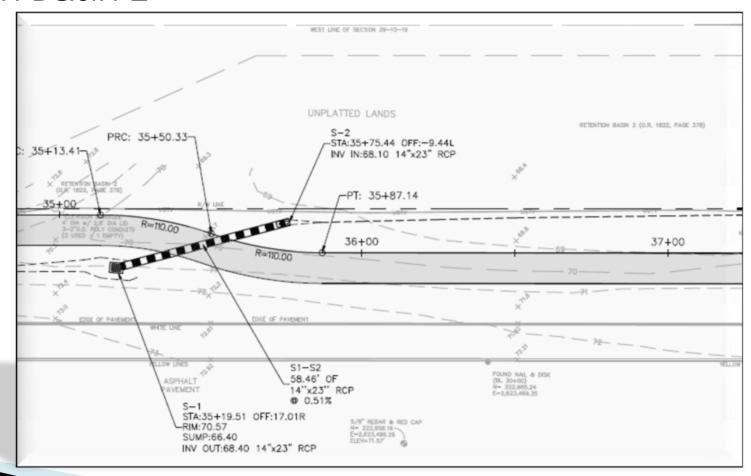




- Retention Basin 2
- Capacity Preserved



Retention Basin 2

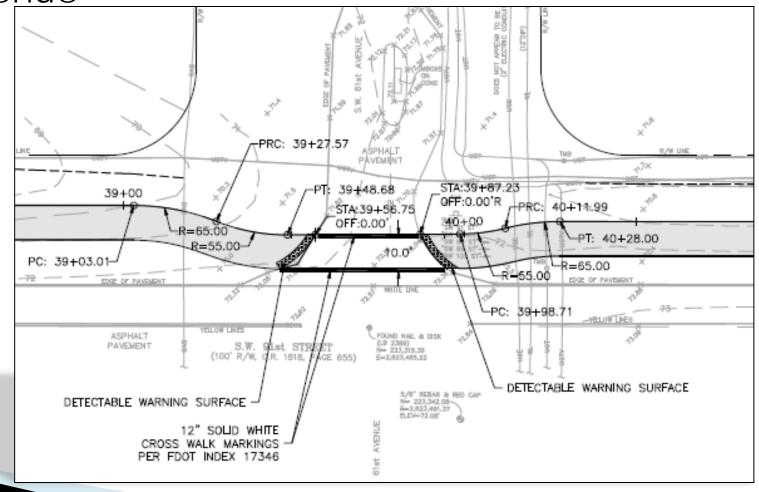


SW 61th Avenue

Beyond Stop Bar



SW 61st Avenue



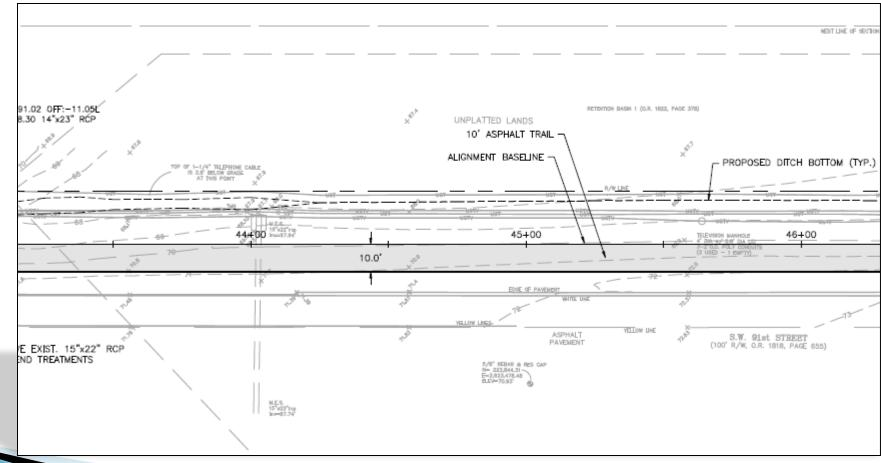


Retention Basin 1

Capacity Preserved



Retention Basin 1



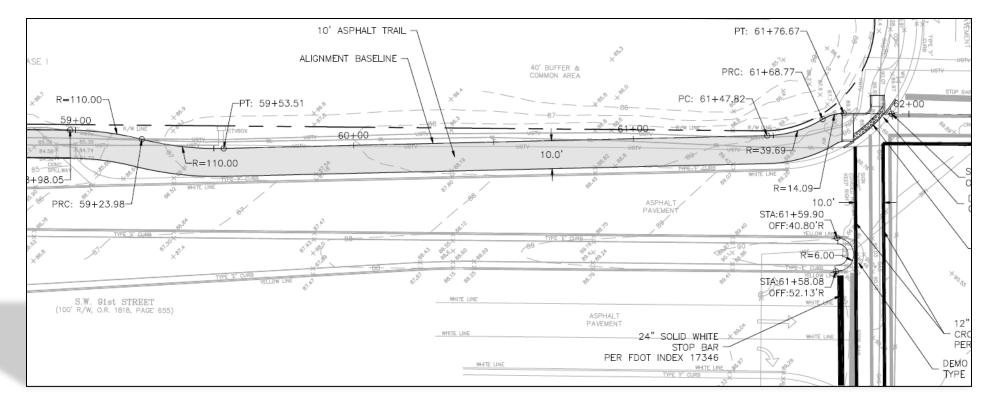


Limited Right-of-Way





SW 91st Street south of SW 46th Boulevard





SW 46th Boulevard Segment

SW 91st Street to Tower Road



Existing Conditions – SW 46th Blvd.

- ▶ 100′ Right-of-Way
- Centerline Of Roadway 2' South & West Of C/L
- No Sidewalks Or Trails Within Right-of-Way
- Drainage Swales Both Sides Except At SW 91st St.
- Raised Median/ Curb And Gutter At SW 91st St.
- Vegetation/Trees/Swale Back
- Minor Utilities



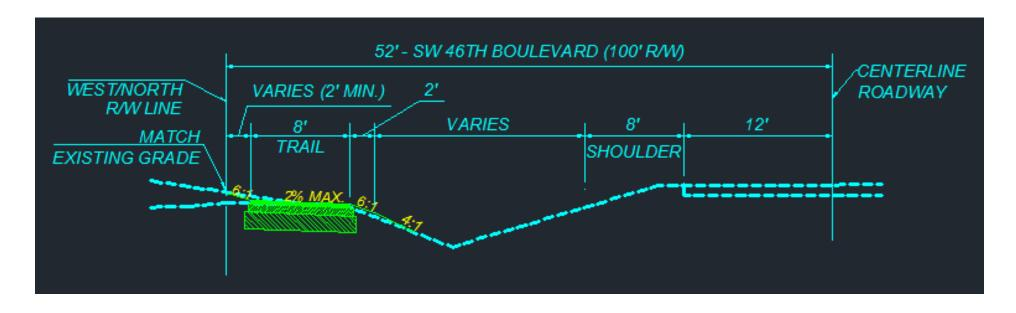


Proposed Alignment – SW 46th Blvd.

- Trail To Be Located Near West R/W Line
- Most Of The Trail Located 2' Off West R/W Line
- Exceptions:
 - Meander To Avoid Obstacles Near SW 91st Street.
 - Beyond Areas Of Steep Embankment
 - 10' South Of North R/W Line Near SW 75th Street



Proposed Typical – SW 46th Blvd.






SW 91st Street/SW 46th Blvd. Intersection

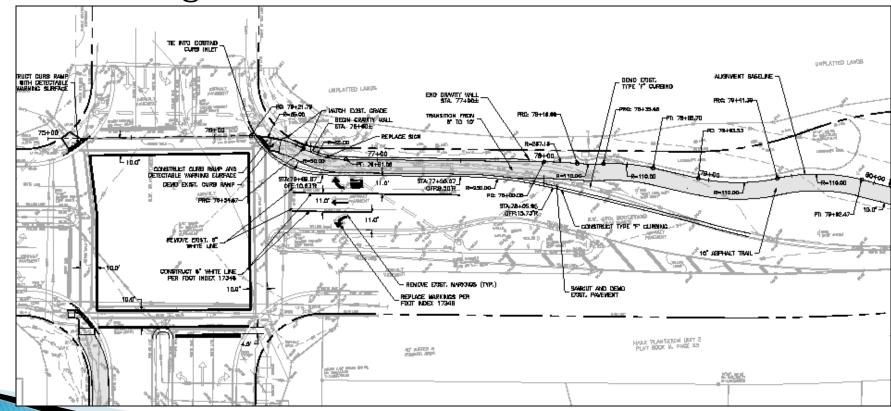
Limited Right-of-Way

Grade Change



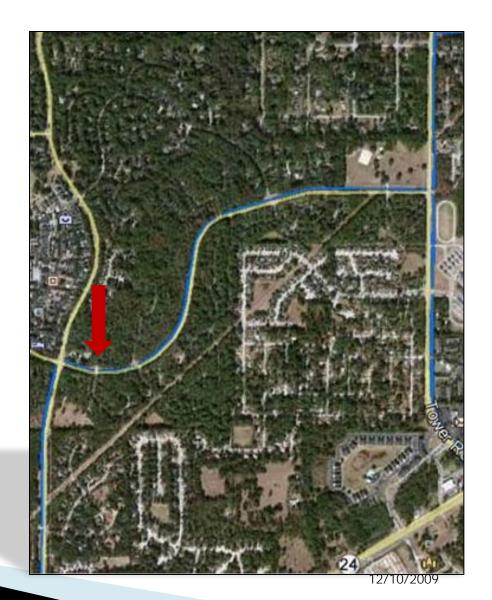
SW 91st Street/SW 46th Blvd. Intersection

- Limited Right-of-Way
- Grade Change



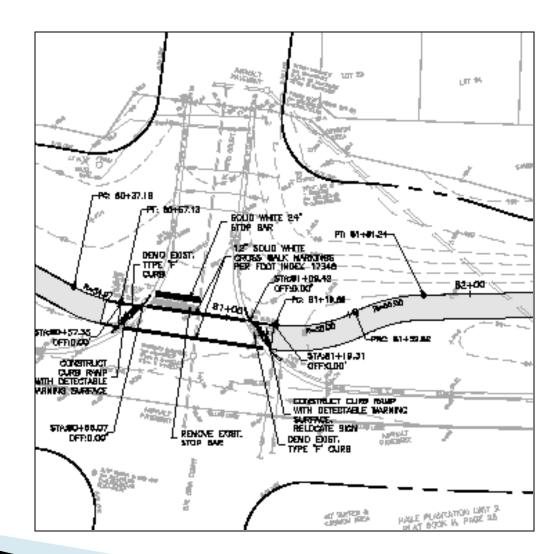


- ▶ SW 88th Court
- Beyond Stop Bar
- Increase Visibility

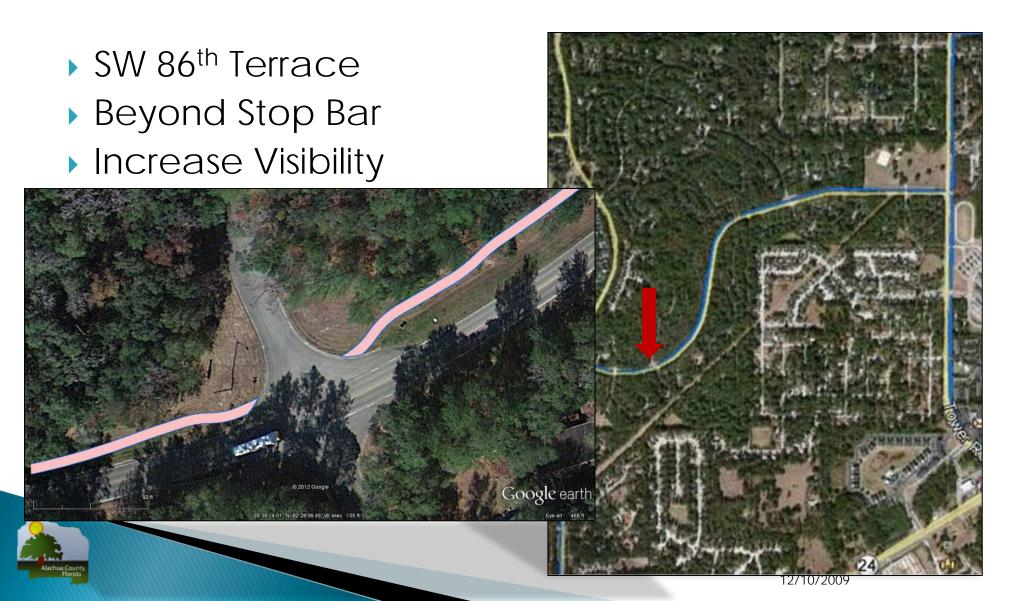




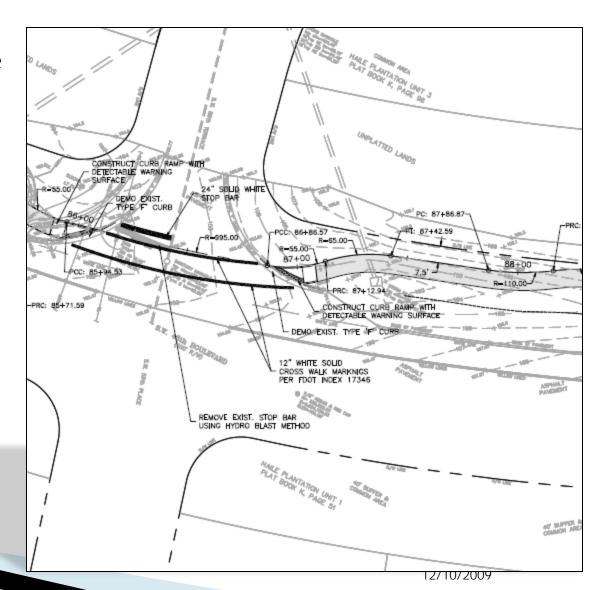
▶ SW 88th Court







▶ SW 86th Terrace



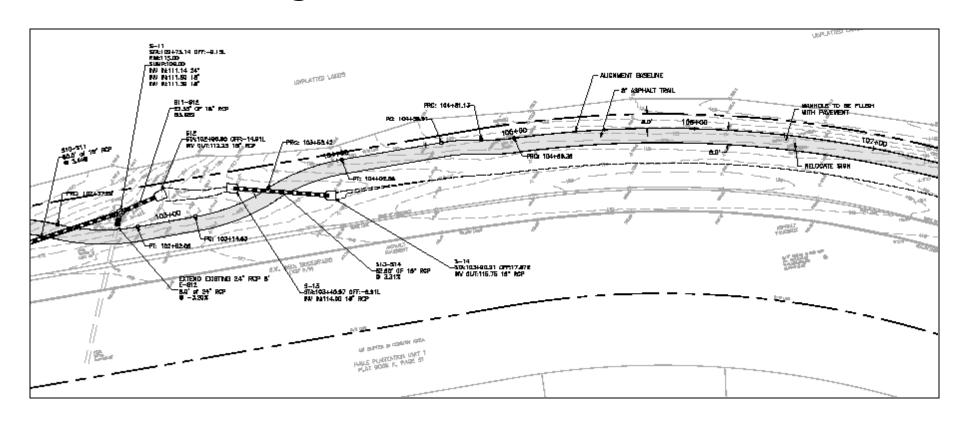


- North/South "Leg"
- Drainage Ditch
- Steep Grades





North/South "Leg"



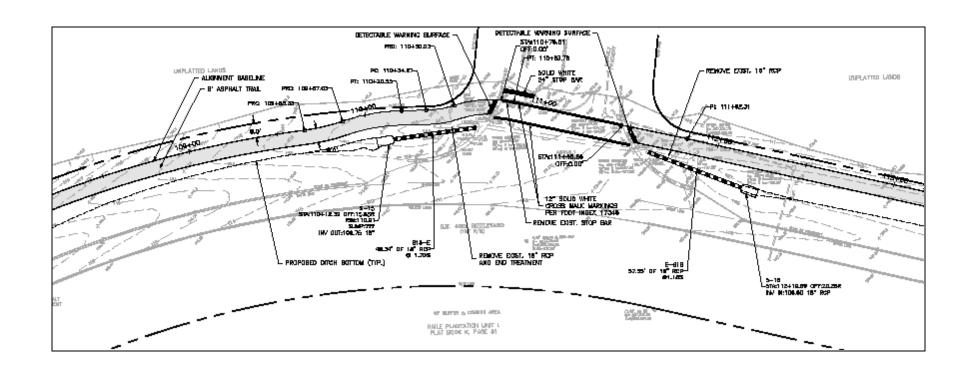


- SW 83rd Terrace
- Beyond Stop Bar and Behind Storm Inlet
- Increase Visibility





▶ SW 83rd Terrace





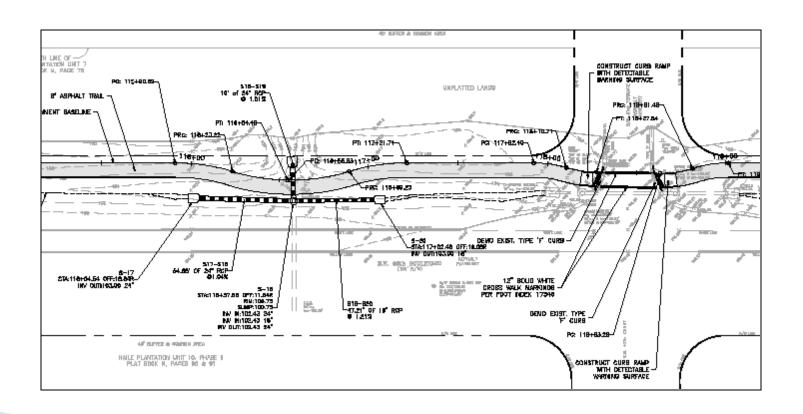
- SW 81st Terrace and Ditch Crossing
- Beyond Stop Bar
- Increase Visibility







SW 81st Terrace





Ditch Crossing at Pasture

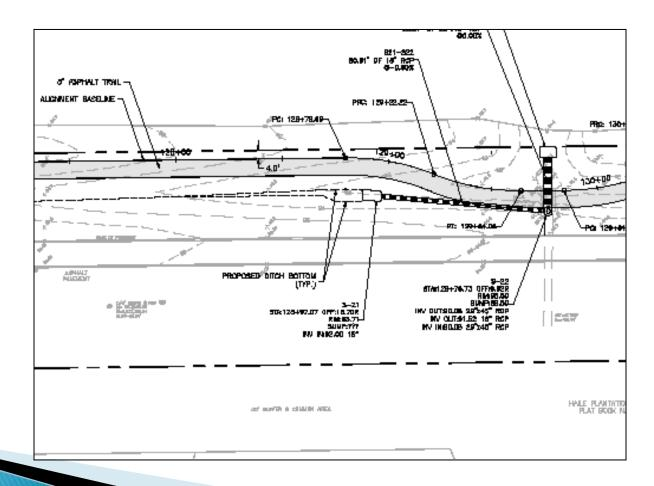
No Need for Handrail





Deviation from the R/W – SW 46th Blvd

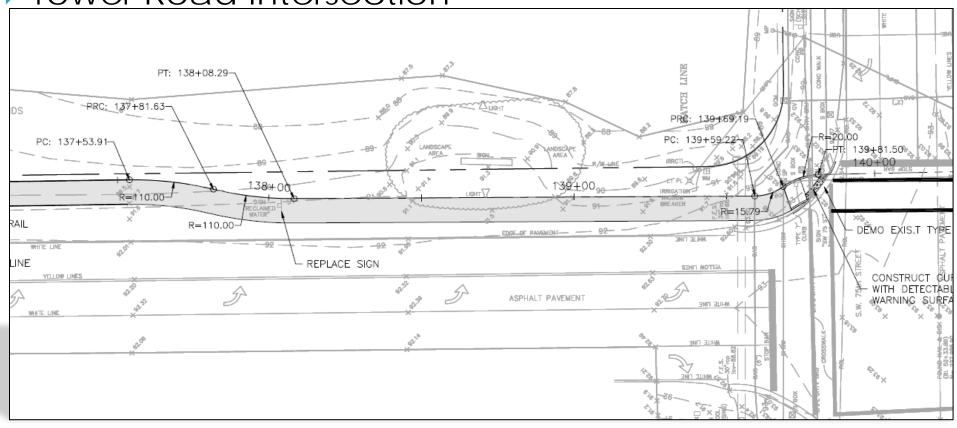
Ditch Crossing







Tower Road Intersection





SW 75th Street and SW 41st Place Segments

Archer Road to Kanapaha Park



Existing Conditions – SW 75th Street

- Right-of-Way Varies From 110' to 167'
- 5' Sidewalks Within Right-of-Way
- Drainage Swales Both Sides Except @ Archer Rd.
- Urbanized With Minimal Vegetation And Trees
- Major Utilities



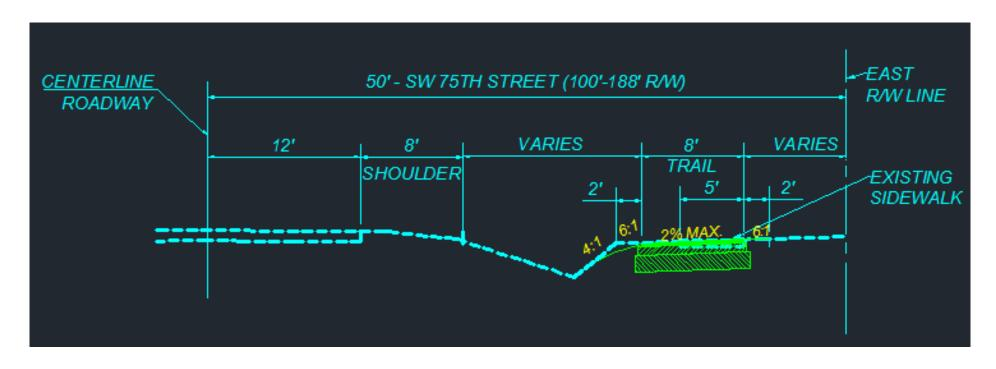


Proposed Alignment – SW 75st Street

- Trail To Be Located On East Side of Roadway
- East Side Of Trail Coincides With Existing Sidewalk
- Exceptions:
 - Kimball Elementary School/Outside R/W/At Existing Sidewalk Edge
 - Beyond Stop Bar At Intersections



Proposed Typical 1 – SW 75th Street





Proposed Typical 2 – SW 75th Street





Existing Conditions – SW 41st Place

- ▶ 80′ Right-of-Way
- No Sidewalks or Trails Within Right-of-Way
- Poorly Defined Drainage Swales
- FEMA 100 Year Flood Plain
- Vegetation and Trees to Back of Swale
- Minimal Horizontal and Vertical Geometry Change
- Minor Utilities

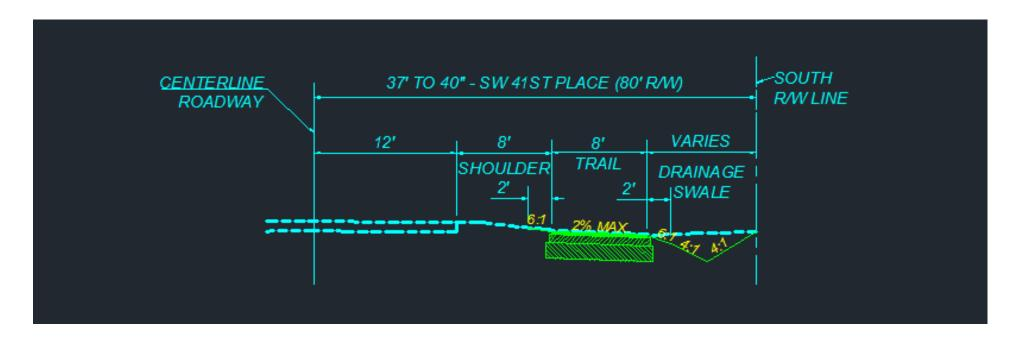


Proposed Alignment – SW 41st Place

- Trail To Be Located On South Side Of Roadway
- Trail Located Along South Right-of-Way Line
- Exceptions:
 - Near SW 75st Intersection
 - Beyond Stop Bar At Intersections



Proposed Typical – SW 41st Place





Project Schedule

- February 4th Metropolitan Transportation Planning Organization
- March 2013 Final Plans to FDOT
- April 2013 Bidding
- Fall 2013 Construction



Questions

Archer Braid Trail

