

Meeting Packet August 3, 2015, 3:00 p.m.



Metropolitan Transportation Planning Organization for the Gainesville Urbanized Area



Serving
Alachua • Bradford
Columbia • Dixie • Gilchrist
Hamilton • Lafayette • Madison
Suwannee • Taylor • Union Counties

2009 NW 67th Place, Gainesville, FL 32653-1603 • 352.955.2200

July 27, 2015

TO:

Metropolitan Transportation Planning Organization for the Gainesville Urbanized Area

FROM:

Robert Hutchinson, Chair

SUBJECT:

Meeting Announcement

The Metropolitan Transportation Planning Organization for the Gainesville Urbanized Area will meet on Monday, August 3, 2015 at 3:00 p.m. This meeting will be held in the Jack Durrance Auditorium, Alachua County Administration Building, Gainesville, Florida.

Attached are copies of the meeting agenda.

If you have any questions concerning this matter, please contact Marlie Sanderson, AICP, Director of Transportation Planning, at 352.955.2200, extension 103.

Attachments

Page Intentionally Left Blank





Alachua • Bradford
Columbia • Dixie • Gilchrist
Hamilton • Lafayette • Madison
Suwannee • Taylor • Union Counties

2009 NW 87th Place, Gainesville, FL 32653-1603 • 352.955.2200

AGENDA METROPOLITAN TRANSPORTATION PLANNING ORGANIZATION FOR THE GAINESVILLE URBANIZED AREA

Jack Durrance Auditorium Alachua County Administration Building, Gainesville, Florida Monday, 3:00 p.m. August 3, 2015

STAFF RECOMMENDATION

Page *3

I. Approval of the Meeting Agenda and Consent Agenda Items

APPROVE BOTH AGENDAS

The MTPO needs to approve the meeting agenda and the consent agenda items.

Page *53 II. Transportation Improvement Program Amendments-Roll Forward Projects

APPROVE STAFF RECOMMENDATION

These projects were not completed during the last fiscal year (2014/15) and need to be included in the current fiscal year (2015/16) that began July 1, 2015.

Page *61 III. Complete Streets

NO ACTION REQUIRED

FDOT District One Secretary Billy Hattaway will discuss FDOT's Complete Streets Policy.

Page *67 IV. List of Priority Projects

APPROVE JOINT RECOMMENDATION

The MTPO needs to approve priority lists for projects that are needed, but not funded.

Page *69 V. Year 2040 Long Range Transportation Plan Update-Needs Plan Project Rankings ACCEPT AS A COMPLETED PLANNING DOCUMENT

The MTPO's consultant will discuss the methodology used to rank Year 2040 Needs Plan projects.

Back Cover

VI. Next MTPO Meeting

NO ACTION REQUIRED

The next MTPO meeting is scheduled for October 5, 2015 at 5:00 p.m.

VII. Comments

- A. MTPO Members*
- B. Citizens Comments*
- C. Chair's Report*

If you have any questions concerning this matter, please contact Marlie Sanderson, AICP, Director of Transportation Planning, at 352.955.2200.

*No backup material included with the attached agenda material.



Serving

Alachua • Bradford

Columbia • Dixie • Gilchrist

Hamilton • Lafayette • Madison

Suwannee • Taylor • Union Counties

2009 NW 87th Place, Gainesville, FL 32653-1603 • 352.955.2200

CONSENT AGENDA METROPOLITAN TRANSPORTATION PLANNING ORGANIZATION FOR THE GAINESVILLE URBANIZED AREA

Jack Durrance Auditorium Alachua County Administration Building, Gainesville Florida Monday, 3:00 p.m. August 3, 2015

STAFF RECOMMENDATION

Page #7 CA. 1 Minutes- June 1, 2015

APPROVE MINUTES

This set of MTPO minutes is ready for review.

Page #19 CA. 2 Adopt Budget for Fiscal Year 2015/16

ADOPT BUDGET

This budget will allow staff to monitor MTPO expenditures and make appropriate adjustments as needed.

Page *23 CA.3 Safety and Access Management Concerns-SW 34th Street, University Avenue and SW 2nd Avenue

NO ACTION REQUIRED

The Florida Department of Transportation will be ready to report on the safety study for this area at the next meeting (October 5, 2015).

Page *29 CA. 4 Transportation Disadvantaged Program Coordinating Board Appointment APPROVE STAFF RECOMMENDATION

Ms. Hogan's application was the only one submitted for the voting Private Transit Industry position on this Board.

Page #33 CA. 5 Transportation Disadvantaged Program Resolution of Appreciation

APPROVE RESOLUTION OF APPRECIATION

This resolution of appreciation recognizes the service of Mr. Andrew Singer while serving as a member of the Alachua County Coordinating Board.

Page *37 CA. 6 Transportation Disadvantaged Program-Status Report

NO ACTION REQUIRED

The MTPO has asked for regular status reports concerning this program.

Page *47 CA. 7 Florida Department of Transportation Correspondence- NO ACTION REQUIRED State Road 24 (Waldo Road) Pedestrian Safety

FDOT will conduct a pedestrian safety and speed study along portions of Waldo Road that is expected to be completed in either September 2015 or October 2015.

Page *49 CA. 8 Florida Department of Transportation Correspondence- NO ACTION REQUIRED Open (Active) Streets Program

FDOT does not have any plans to extend maintenance of traffic support for this Program beyond September 2015.

Page *51 CA. 9 Florida Department of Transportation Correspondence- NO ACTION REQUIRED State Road 26 (University Avenue) Speed Limit

FDOT does not currently use variable speed limits and, therefore, will not be lowering the speed limit on University Avenue.

Consent

Agenda

Enclosures



MINUTES METROPOLITAN TRANSPORTATION PLANNING ORGANIZATION FOR THE GAINESVILLE URBANIZED AREA

Jack Durrance Auditorium

Alachua County Administration Building

Gainesville, Florida

3:00 p.m. Monday

June 1, 2015

MEMBERS PRESENT

MEMBERS ABSENT

OTHERS PRESENT

Robert Hutchinson, Chair

None

See Exhibit A

Ed Braddy Harvey Budd

Mike Byerly

Craig Carter Todd Chase

Chuck Chestnut Ken Cornell

Charles Goston
Doug Jones

Jim Knight/Greg Evans

Lee Pinkoson
Curtis Reynolds
Helen Warren
Randy Wells

STAFF PRESENT

Scott Koons Marlie Sanderson Michael Escalante

CALL TO ORDER

Chair Robert Hutchinson called the meeting to order at 3:04 p.m. he welcomed Commissioners Budd and Goston to the MTPO.

I. APPROVAL OF THE MEETING AGENDA AND CONSENT AGENDA

MOTION: Commissioner Budd moved to approve the Consent Agenda and Meeting Agenda. Commissioner Warren seconded; motion passed unanimously.

II. UNIVERSITY AVENUE MULTIMODAL STUDY- PHASE 2 REPORT

Mr. Sanderson stated that the consultant has completed the SR 26/University Avenue Multimodal Emphasis Corridor Study- Phase 2 Report.

Mr. Bruce Landis, Sprinkle Consulting Vice President, and Mr. Peyton McLeod, Sprinkle Consulting Project Manager, discussed the draft Phase 2 Report and answered questions.

A member asked about rerouting the rail/trail to E 10th Street and NE 3rd Avenue.

Mr. Landis stated that the study was limited to the University Avenue right-of-way.

Mr. Mark Goldstein and Mr. Bob Karp spoke regarding the SR 26/University Avenue Multimodal Emphasis Corridor Study- Phase 2 Report.

A member suggested lowering the speed limits within the corridor.

Mr. Jim Knight, FDOT Urban Planning and Modal Administrator, discussed the process for lowering speed limits on University Avenue and answered questions. He noted that FDOT followed Florida Statutes for setting speed limits.

A member asked about using variable speed limit signage for certain times of day or special events.

A member suggested designating this road in a manner similar to what is done in school zones.

A member noted that high schools don't have school zone speed limit reductions.

Mr. Sanderson stated that the SR 26/University Avenue Multimodal Emphasis Corridor Study-Phase 2 Report project recommendations will come back to the MTPO before projects go forward for implementation.

MOTION: Commissioner Cornell moved to accept the SR 26/University Avenue Multimodal Emphasis Corridor Study- Phase 2 Report as a completed document and forward the report to the Florida Department of Transportation (FDOT). Commissioner Carter seconded; motion passed unanimously.

MOTION: Commissioner Cornell moved to authorize the Chair to send a letter to the Florida Department of Transportation (FDOT) to consider reducing the speed limits on University Avenue (State Road 26) from Gale Lemerand Drive to Waldo Road (State Road 24) overall, during specific times-of-day and during special events. Commissioner Wells seconded; motion passed unanimously.

III WEST UNIVERSITY AVENUE AT NW 13TH STREET-RIGHT OF WAY ISSUES AND "THE STANDARD OF GAINESVILLE"

Chair Hutchinson stated that a member has requested an opportunity for discussion of right-of-way issues at the West University Avenue at West 13th Street intersection with respect to "The Standard of Gainesville" development.

Mr. Ralph Hilliard, Gainesville Planning Manager, discussed the "The Standard of Gainesville" project status and answered questions.

Mr. Knight stated that FDOT has received a driveway permit application and it is under review. He said that FDOT has not determined whether there is significant traffic congestion at the intersection.

A member asked about the level of congestion at the intersection.

Mr. Max Eliot, Gainesville Traffic Center Engineer, reported that the intersection was failing in the peak period.

Mr. Russ Blackburn, Gainesville City Manager, stated that "The Standard of Gainesville" has reached the point of pulling development permits.

Mr. Sanderson noted that the project does not involve any federal or state funds. He said that this agenda item was for information only and there is no MTPO action required.

IV. REGIONAL TRANSIT SYSTEM- UNIVERSAL ACCESS REPORT

Mr. Sanderson stated that the MTPO, at its February 2, 2015 meeting, requested a presentation concerning an update of the 2005 Universal Access and Fare-Free Transit Report.

Mr. Matthew Muller, Regional Transit System Chief Transit Planner, discussed the Universal Access and Fare-Free Transit Report and answered questions.

A member discussed his concerns regarding consistency benefits for providing fare-free service.

A member stated that he was more interested in smaller fare-free zones or routes rather than a Systemwide fare-free program.

Chair Hutchinson suggested that the member could work with Regional Transit System staff regarding fare-free zones.

V. TRANSPORTATION IMPROVEMENT PROGRAM-

Mr. Sanderson stated that the Transportation Improvement Program is the most important document that is approved each year. He said that the Transportation Improvement Program is a staged implementation program of transportation projects consistent, to the maximum extent feasible, with adopted comprehensive plans of Alachua County and the City of Gainesville. He added that, in order for Federal transportation funds to be spent in the Gainesville Metropolitan Area, they must be approved by the Metropolitan Transportation Planning Organization for the Gainesville Urbanized Area and included in this report. He noted and answered questions regarding five significant projects- the Archer Road Project, Development and Environmental Study from the City of Bronson to Tower Road; SW 40th Boulevard Extension Project between Archer Road and SW 34th Street; Interstate 75 Resurfacing Projects from the Marion Countyline to NW 39th Avenue; Newberry Road Resurfacing Project from NW 80 Boulevard to West 38th Street; and the West 34th Street Resurfacing Project from Archer Road to NW 5th Avenue.

A member asked about the alignment of the UF Campus Greenway Trail.

Mr. Curtis Reynolds, University of Florida Vice President for Business Affairs, stated that the UF Campus Greenway Trail is included in the Campus Master Plan.

Mr. Sanderson stated that staff will provide the MTPO detailed information concerning the UF Campus Greenway Trail.

Ms. Debbie Leistner, Gainesville Transportation Planning Manager, discussed the SW 27th Street Sidewalk Project and answered questions.

MOTION: Commissioner Cornell moved to approve the Fiscal Years 2015-16 to 2019-20 Transportation Improvement Program. Commissioner Carter seconded. Mr. Sanderson conducted a show-of-hands vote; motion passed unanimously.

VI. DRAFT YEAR 2040 NEEDS PLAN PUBLIC HEARING

A. WELCOME AND OPENING REMARKS

Chair Hutchinson declared the public hearing open.

B. DRAFT YEAR 2040 NEEDS PLAN PRESENTATION

Mr. Sanderson discussed the Year 2040 Long Range Transportation Plan Update development timeline and answered questions. He discussed the recommendation of the MTPO Advisory Committees and staff. He introduced the MTPO's consultant, Mr. Wiley Page, Atkins Group Manager.

Mr. Page and Mr. Wiatt Bowers, Atkins Project Manager, discussed the Year 2040 Needs Plan and answered questions.

Mr. Bowers noted the differences between transit-emphasis and highway-emphasis alternatives and discussed the draft Needs Plan projects. He said that the Federal Highway Administration does not recognize needs plans but that FDOT strongly encourages them. He noted that the draft Needs Plan is consistent with City of Gainesville and Alachua County comprehensive plans. He added that the MTPO will get a draft year 2040 Cost Feasible Plan at its August meeting.

A member discussed offstreet bicycle facilities along major corridors and asked about the Waldo Road Multimodal Emphasis project from the Year 2035 Cost Feasible Plan.

Mr. Sanderson noted that the project is not in the draft Year 2040 Needs Plan but that it could be added.

A member discussed the NW 19th Lane Cycletrack project.

Mr. Sanderson stated that it was MTPO staff's understanding that this project was going before the City Commission later this month.

Mr. Paul Folkers, Gainesville Assistant City Manager, stated that the project was referred to the City's Public works Committee and would be brought to the City Commission at its June 18th meeting.

Mr. Sanderson said that there would be project recommendations from the University Avenue Multimodal Study incorporated into the List of Priority Projects.

A member suggested inclusion of bus rapid transit projects.

A member asked if the SpringHills area projects were to be privately funded.

Mr. Bowers said that all projects that relieve congestion are included in the model regardless of funding source.

Mr. Jeff Hays, Alachua County Transportation Planning Manager, stated that County staff asked the consultant to include the SpringHills area projects in the draft Needs Plan.

A member asked about excluding the NW 83rd Street extension projects from the draft Year 2040 Needs Plan because of inconsistency with the Alachua County Comprehensive Plan.

Mr. Hays said project number 15 is in the County's Capital Improvement program. He discussed the NW 83rd Street extension projects and said they could be included in the Needs Plan. He noted that County staff asked that only projects included in Alachua County Comprehensive Plan be placed in the draft Year 2040 Needs Plan.

A member suggested a color-coded list of City, County and MTPO projects.

Mr. Bowers said that such a list could be developed.

Chair Hutchinson suggested that the staff recommendation could be a starter motion.

MOTION: Commissioner Byerly moved to:

- 1. consider the impact that Needs Plan project numbers 6, 9 and 10 (in the SpringHills area) will have on the scenic road attributes/characteristics of Millhopper Road before these projects are funded for construction;
- 2. work with the property owner immediately north of NW 122nd Street with respect to Needs Plan project number 1 to try and avoid splitting this parcel into two parts; and
- 3. approve the Year 2040 Needs Plan revised to include project numbers 3, 4, 5 and 22.

Commissioner Cornell seconded.

FRIENDLY AMENDMENT

Commissioner Wells recommended the inclusion of a Waldo Road/Williston Road Safety Study from SE 16th Avenue (State Road 226) to NE 39th Avenue (State Road 222). Commissioners Byerly and Cornell accepted the amendment.

C. PUBLIC COMMENTS AND QUESTIONS

Chair Hutchinson asked for public comment.

Mr. Gerry Dedenbach spoke and provided written comments on the draft Year 2040 Needs Plan.

D. CLOSE PUBLIC HEARING

Chair Hutchinson closed the public hearing.

VII. ADOPTION OF YEAR 2040 NEEDS PLAN

Chair Hutchinson restated the motion on the Year 2040 Needs Plan.

Mr. Sanderson noted the recommendation to realign project number 1.

FRIENDLY AMENDMENT

Chair Hutchinson recommended modifying the alignment of project number 1 to the Gainesville Regional Utilities easement. Commissioners Byerly and Cornell accepted the amendment.

A member discussed the possibility of a loop road.

A member discussed the provision of temporary driveway permits and frontage roads. He suggested that MTPO staff work with local staff regarding access management concepts that could be incorporated into roadway design.

ORIGINAL MOTION AS AMENDED:

Commissioner Byerly moved to:

- 1. consider the impact that Needs Plan project numbers 6, 9 and 10 (in the SpringHills area) will have on the scenic road attributes/characteristics of Millhopper Road before these projects are funded for construction;
- 2. work with the property owner immediately north of NW 122nd Street with respect to Needs Plan project number 1 to try and avoid splitting this parcel into two parts; and
- 3. approve the Year 2040 Needs Plan revised:
 - a. to include project numbers 3, 4, 5 and 22;
 - b. to include a Waldo Road/Williston Road Safety Study from SE 16th Avenue (State Road 226) to NE 39th Avenue (State Road 222) (see Exhibit 1); and
 - c. to modify the alignment of project number 1 to the Gainesville Regional Utilities easement (see Exhibit 2).

Commissioner Cornell seconded. Mr. Sanderson conducted a show-of-hands vote; motion passed unanimously.

VIII. NEXT MTPO MEETING

Mr. Sanderson announced that the next MTPO meeting is scheduled for August 3, 2015 at 3:00 p.m.

IX. COMMENTS

A. MTPO MEMBERS

A member discussed the Open Streets efforts that were occurring statewide.

MOTION: Commissioner Wells moved to request that the Florida Department of Transportation extend funding for the Open Streets maintenance of traffic for an additional fiscal year. Commissioner Cornell seconded; motion passed unanimously.

There were no citizen comments.	×	
C. CHAIR'S REPORT		
There was no Chair's Report.		
There was no chair's Report.		
ADJOURNMENT		
The meeting was adjourned at 6:40 p.m.		
Date	Chuck Chestnut, IV	2

B. CITIZENS

EXHIBIT A

Interested Citizens	Alachua County	City of Gainesville
K R Bount	Mike Fay	Dekova Batey
Wiatt Bowers	Corbet Hanson	Russ Blackburn
David Coffey	Jeff Hays	Max Eliot
Gerry Dedenbach		Paul Folkers
Joseph Floyd		Jesus Gomez
Bruce Frendahl		Ralph Hilliard
Mark Goldstein		Debbie Leistner
Bob Karp		Matthew Muller
Bruce Landis		Teresa Scott
Kamal Latham		

Florida Department of Transportation

Jim Green

Suzanne Mann

Peyton McLeod

Robert Mounts

Wiley Page

Luke Tia

Chuck Woods

 $t:\\ \mbox{$mike$}\mbox{$minutes$}\mbox{$jun01$}\mbox{$min.doc}$

^{*} By telephone

Spoke and provided written comments



Serving

Alachua • Bradford

Columbia • Dixie • Gilchrist

Hamilton • Lafayette • Madison

Suwannee • Taylor • Union Counties

2009 NW 67th Place, Gainesville, FL 32653 - 1603 • 352.955.2200

CONSENT AGENDA METROPOLITAN TRANSPORTATION PLANNING ORGANIZATION FOR THE GAINESVILLE URBANIZED AREA

Jack Durrance Auditorium Alachua County Administration Building Gainesville, Florida Monday, 3:00 p.m. June 13, 2015

STAFF RECOMMENDATION

Page #9 CA. 1 MTPO Minutes- April 13, 2015

APPROVE MINUTES

This set of MTPO minutes is ready for review.

Page *19 CA. 2 Certification of the Metropolitan Transportation Planning Process

APPROVE STAFF RECOMMENDATION

The Florida Department of Transportation is recommending certification of the MTPO planning program.

Page #23 CA. 3 Fiscal Year 2014 Audit

APPROVE COMMITTEE RECOMMENDATION

The Audit Review Committee recommends acceptance of the audit report and approval of the invoice for payment.

Page *55 CA. 4 Section 5305(d) Grant Application

APPROVE STAFF RECOMMENDATION

Each year, the MTPO submits a grant application for Section 5305(d) funds which are used for planning activities for bicycle, pedestrian and transit projects.

Page *63 CA. 5 Unified Planning Work Program Amendments

APPROVE STAFF RECOMMENDATION

This amendment is needed in order to receive the allocation of Section 5305(d) funds for this year.

Page *71 CA. 6 State Infrastructure Bank (SIB) Loan and Surface Transportation Program (STP) Funds APPROVE STAFF RECOMMENDATION

The City Commission needs the MTPO to approve the use of STP funds for this loan repayment.

-15-

Page *89 CA. 7 Tower Road Tiger Grant Application- APPROVE STAFF RECOMMENDATION

Alachua County Staff has requested a letter of support for this project from the MTPO.

Page *93 CA. 8 Transportation Disadvantaged Program- Alachua County Coordinating Board Reappointments APPROVE STAFF RECOMMENDATION

The MTPO needs to reappoint Ms. Curtis, Mr. East, Ms. Louton and Ms. Wright.

Page *99 CA. 9 Transportation Disadvantaged Program-Resolution of Appreciation APPROVE STAFF RECOMMENDATION

This resolution recognizes Ms McKay for her service on the Coordinating Board since October 2007.

Page *105 CA. 10 Transportation Disadvantaged Program-Coordinating Board Membership Certification APPROVE STAFF RECOMMENDATION

Each year, the MTPO certifies that the membership of this Board complies with administrative rule requirements and, to the maximum extent feasible, represents a cross section of the community.

Page *109 CA. 11 Transportation Disadvantaged Program-Planning Grant Resolution, Fiscal Year 2015-16

APPROVE STAFF RECOMMENDATION

Each year, the MTPO submits this grant application to receive state funds for providing staff services to the Alachua County Coordinating Board.

Page *115 CA. 12 Transportation Disadvantaged Program-Funding Allocations NO ACTION REQUIRED

At its April 2015 meeting, the MTPO requested information concerning Alachua County transportation disadvantaged trust fund allocations for the past five years.

Page *119 CA. 13 Transportation Disadvantaged Program-Status Report NO ACTION REQUIRED

The MTPO has asked for regular status reports concerning this program.

Page *131 CA. 14 Regional Transit System Funding

NO ACTION REQUIRED

At its April 2015 meeting, the MTPO requested information from the Regional Transit System concerning transit revenue by funding source information for the last five years.

EXHIBIT 1 2040 Long Range Transportation Plan - Adopted Needs Plan*

	Roadway Projects
1	NW 122nd Street - Two-lane extension from Newberry Road to NW 39th Avenue using GRU easement
$\frac{1}{2}$	NW 23rd Avenue – Two-lane extension from NW 98th Street to NW 143rd Street (separated into 2a & 2b)
3	NW 76th Boulevard – Two-lane extension from terminus to NW 83rd Street Extension
4	NW 83rd Street – Two-lane extension from NW 39th Avenue to Springhills Boulevard
5	NW 83rd Street – Two-lane extension from Newberry Road to NW 15th Place
6	NW 83rd Street – Two-lane extension from NW 39th Avenue to Springhills Boulevard
$\frac{-}{7}$	Springhills Boulevard – New two-lane roadway from NW 122nd Street to NW 83rd Street
8	NW 98th Street – Two-lane extension from NW 39th Avenue to Springhills Boulevard
9	NW 91st Street – Two-lane extension from terminus to Springhills Boulevard
10	Springhills Connector – New two-lane roadway from Springhills Boulevard to Millhopper Road
11	NW 23rd Avenue – Widen to 4 lanes from NW 98th Street to NW 83rd Street
12	NW 23rd Avenue – Widen to 4 lanes from NW 83rd Street to NW 58th Boulevard
13	Archer Road – Widen to 4 lanes from Tower Road to SW 122nd Street (MTPO boundary)
14	SW 20th/SW 24th Avenue – Widen to 4 lanes from SW 61st Street to SW 62nd Boulevard
15	SW 63rd Boulevard – Two-lane extension from Archer Road to SW 24th Avenue
17	SW Williston Road – Widen to 4 lanes from SW 62nd Avenue to Interstate-75
18	SW 23rd Terrace Extension – Two-lane extension from Archer Road to Hull Road
$\frac{10}{22}$	NW 83rd Street – Widen to 4 lanes from NW 23rd Avenue to NW 39th Avenue
27	SW 62nd Boulevard – Four-lane extension from Butler Plaza to SW 20th Avenue
$\frac{27}{28}$	SW 24th Avenue – Two-lane extension SW 40th Boulevard to SW 43rd Street
29	Hull Road – Two-lane extension from SW 38th Terrace to SW 43rd Street
30	Radio Road – Two-lane extension from SW 34th Street to Hull Road
$\frac{30}{31}$	SW 47th Avenue – Two-lane extension from SW 34th Street to Williston Road
32	SE 6th Street – New two-lane roadway from SE Depot Avenue to SE 4th/5th Avenue
33	SE 21st Street – Two-lane extension from SE 8th Avenue to SE Hawthorne Road
34	SW 20th Avenue – Widen to 4 lanes from SW 62nd Boulevard to SW 43rd Street
36	SW 62nd Boulevard – Widen to 4 lanes from SW 20th Avenue to Newberry Road
37	NW 34th Street – Widen to 4 lanes from University Avenue to NW 16th Avenue
38	NW 34th Street – Widen to 4 lanes from NW 16th Avenue to NW 39th Avenue
39	NW 34th Street – Widen to 4 lanes from NW 39th Avenue to US 441
40	Waldo Road/Williston Road - Safety Study from SE 16th Avenue to NE 39th Avenue
	Transit Projects
41	Increase weekday frequencies on City routes (minimum 30 minutes frequency)
42	Increase weekday operating hours on City routes (minimum 14 hours service)
43	Expand weekend service on City routes (minimum 60 mininutes frequency & 10 hours service)
45	Oaks Mall Transit Center / Park & and Ride Facility
50	Extend service in southwest Gainesville (SW 40th Boulevard and SW 47th Avenue area)
51	Extend service in south Gainesville (South Main Street and Williston Road area)
52	Intercity Weekday Commuter Service to/from High Springs & Alachua
53	Intercity Weekday Commuter Service to/from Newberry
54	Intercity Weekday Commuter Service to/from Archer
55	Intercity Weekday Commuter Service to/from Hawthorne
56	Intercity Weekday Commuter Service to/from Waldo
	I and the same of

2040 Long Range Transportation Plan - Adopted Needs Plan*

	Transit Projects (Continued)
57	University of Florida Transit Center
58	Santa Fe College Transit Center
59	Hawthorne Park & Ride Facility
60	Celebration Pointe Park and Ride
61	Springhills Area Park and Ride (North of 39th Avenue)
62	Newberry Village Park and Ride (Newberry Road just east of Fort Clarke Boulevard)
63	Eastside Activity Center Park and Ride (SE 43rd Street and Hawthorne Road)
64	Waldo Park & Ride Facility
65	Archer Park & Ride Facility
	Other Projects
66	Hawthorne Braid - Extend CSX trail from NW 16th Avenue to NW 39th Avenue
67	University Braid – New trail on University Avenue from Waldo Road to NE 55th Boulevard
69	Archer Braid - Construct overpass of Hull Road / SW 34th Street intersection
70	SW 40th Boulevard - Construct trail from SW 34th Street to Archer Braid at SW 30thAvenue
72	Intelligent Transportation System Program - Miscellaneous Intelligent Transportation System Projects
73	Pedestrian Program - Miscelllaneous sidewalk and other pedestrian projects
74	Bicycle Program - Miscellaneous bicycle lanes and facilities
75	Transit Program - Miscellaneous transit facilities and amenities
	Additional Bicycle/Pedestrian Projects (added following public workshop)
76	Miscellaneous pedestrian crossing projects, including auditory signals
77	Multimodal Emphasis Corridor on NW/SW 13th Street from NW 33rd Avenue to Archer Road
78	Multimodal Emphasis Corridor on SR 26 from Gale Lemerand to Waldo Road
79	Glen Springs Braid - Construct shared use path on Glen Springs Road corridor from NW 34th Street to NW 16th Terrac
80	Bivens Braid - Construct shared use path on SW 23rd Street from SW 23rd Terrace to Archer Road
81	Glen Springs Braid - NW 19th Lane - Construct two-way cycle track from NW 16th Terrace to NW 13th Street
82	Millhopper Braid – Construct bike lanes on NW 16th Avenue from NW 13th Street to N Main Street
83	Williston Road - Construct bicycle/pedestrian trail from Interstate 75 to Waldo Road
	Additional Transit Projects (added following public workshop)
85	Extend regular transit service through Celebration Pointe
86	Extend regular transit service through Springhills
87	Five Points Transfer Station
	Aspirational Projects (beyond 2040)
88	NW 83rd Street - Provide dedicated transit lanes from NW 23rd Avenue to NW 39th Avenue
89	Celebration Pointe Boulevard - Provide dedicated transit lanes from SW 62nd Boulevard to SW Archer Road
90	SW Archer Road - Provide dedicated transit lanes from Celebration Pointe to SW 91st Street
91	SW 91st Street - Provide dedicated transit lanes from SW Archer Road to SW 46th Boulevard
92	SW 122nd Street - Provide dedicated transit lanes from SW 46th Boulevard to SW 24th Avenue (partial new corridor)
93	SW 122nd Street - Provide dedicated transit lanes from SW 24th Avenue to Newberry Road
94	Newberry Road - Provide dedicated transit lanes from Interstate-75 to NW 143rd Street
95	Fort Clarke Boulevard - Provide dedicated transit lanes from NW 23rd Avenue to NW 15th Place
96	NW 15th Place - Provide dedicated transit lanes from Fort Clarke Boulevard to NW 76th Boulevard
97	NW 76th Boulevard - Provide dedicated transit lanes from NW 15th Place to Newberry Road
	NW 122nd Street - Provide dedicated transit lanes from Newberry Road to Springhills Boulevard
98	IVW 1221d Street - 1 Tovide dedicated trails trailes from Newberry Road to opting this Bodievard
98 99	Springhills Boulevard – Provide dedicated trabsit lanes from NW 122nd Street to NW 83rd Street SW Hawthorne Road – Provide dedicated trabsit lanes from SE 27th Street to SE 43rd Street



Alachua • Bradford

Columbia • Dixie • Gilchrist

Hamilton • Lafayette • Madison

Suwannee • Taylor • Union Counties

2009 NW 67th Place, Gainesville, FL 32653-1603 • 352.955.2200

July 27, 2015

Council

North

Central

Florida

Regional Planning

TO:

Metropolitan Transportation Planning Organization

for the Gainesville Urbanized Area

FROM:

Scott R. Koons, AICP, Executive Director

SUBJECT:

Budget for Fiscal Year 2015-16

RECOMMENDATION:

Adopt the budget for Fiscal Year 2015-16 as recommended by staff.

BACKGROUND:

As you know, the Metropolitan Transportation Planning Organization for the Gainesville Urbanized Area adopts the Unified Planning Work Program which outlines the anticipated transportation planning expenditures each year for the period beginning on July 1 and ending on June 30. However, since the Metropolitan Transportation Planning Organization for the Gainesville Urbanized Area is a governmental entity under Florida state law, the Metropolitan Transportation Planning Organization for the Gainesville Urbanized Area fiscal year begins on October 1. Consequently, a fiscal year budget needs to be adopted that can be monitored and adjusted appropriately during the year as decisions are made with respect to program activities.

If you have any questions concerning this matter, please do not hesitate to contact me. Staff will be available at the Metropolitan Transportation Planning Organization for the Gainesville Urbanized Area meeting to answer any questions concerning the budgets.

Attachment

METROPOLITAN TRANSPORTATION PLANNING ORGANIZATION FOR THE GAINESVILLE URBANIZED AREA

BUDGET

Fiscal Year October 1, 2015 to September 30, 2016 Adopted August 3, 2015

REVENUES

Florida Department of Transportation	\$ 679,500
Florida Transportation Disadvantaged Commission	24,100
Alachua County	9,600
City of Gainesville	14,400
In-Kind Contributions (Florida Department of Transportation)	109,200
TOTAL REVENUES	\$ 836,800
EXPENDITURES	
Contractual Services	\$ 710,300
Legal Advertisements	7,000
Audit	6,300
Travel	2,000
Memberships	500
Office Supplies	1,500
In-Kind Services (Florida Department of Transportation)	109,200
TOTAL EXPENDITURES	\$ 836,800



Alachua . Bradford Columbia · Dixie · Gilchrist

Suwannee + Taylor • Union Counties

Hamilton • Lafayette • Madison

2009 NW 67th Place, Gainesville, FL 32653 - 1603 • 352.955.2200

July 27, 2015

North

Central

Florida

Regional Planning

Council

TO:

Metropolitan Transportation Planning Organization for the Gainesville Urbanized Area

FROM:

Marlie Sanderson, AICP, Director of Transportation Planning

SUBJECT:

Safety and Access Management Concerns-

SW 34th Street, University Avenue and SW 2nd Avenue

STAFF RECOMMENDATION

No action required. This agenda item is for information only.

BACKGROUND

At its meeting on February 2, 2015, the Metropolitan Transportation Planning Organization for the Gainesville Urbanized Area discussed safety and access management concerns in the Westgate Shopping Center area on State Road 26 (W. University Avenue), State Road 26A (SW 2nd Avenue) and State Road 121 (W. 34th Street). During this discussion, the Metropolitan Transportation Planning Organization for the Gainesville Urbanized Area approved a motion to request that the Florida Department of Transportation (see Exhibit 1):

- investigate the feasibility and cost of installing a flashing sign before the hill on State "1. Road 121 (SW 34th Street) for northbound traffic approaching State Road 26A (SW 2nd Avenue) to warn motorists during periods of significant traffic congestion; and
- when completed, send the traffic safety study, that is currently being prepared for this 2. area, to the Alachua County Transportation Disadvantaged Coordinating Board and the Bicycle/Pedestrian Advisory Board for review and comment."

In response, the Florida Department of Transportation hired a consultant to conduct a safety study for this area (see Exhibit 2). At the August 3, 2015 meeting, the Florida Department of Transportation will give a status report concerning this study.

EXHIBIT 1



Serving
Alachua • Bradford
Columbia • Dixie • Gilchrist
Hamilton • Lafayette • Madison
Suwannee • Taylor • Union Counties

2009 NW 67th Place, Gainesville, FL 32653-1603 • 352.955.2200

February 3, 2015

Mr. Greg Evans, P. E., District 2 Secretary Florida Department of Transportation 1109 South Marion Avenue Lake City, FL 32025-5847

RE: Safety and Access Management Concerns- State Road 26, State Road 26A and State Road 121

Dear Secretary Evans:

At its meeting on February 2, 2015, the Metropolitan Transportation Planning Organization for the Gainesville Urbanized Area discussed safety and access management concerns in the Westgate Shopping Center area on State Road 26 (W. University Avenue), State Road 26A (SW 2nd Avenue) and State Road 121 (W. 34th Street). During this discussion, the Metropolitan Transportation Planning Organization for the Gainesville Urbanized Area approved a motion to request that the Florida Department of Transportation:

- "1. investigate the feasibility and cost of installing a flashing sign before the hill on State Road 121 (SW 34th Street) for northbound traffic approaching State Road 26A (SW 2nd Avenue) to warn motorists during periods of significant traffic congestion; and
- 2. when completed, send the traffic safety study, that is currently being prepared for this area, to the Alachua County Transportation Disadvantaged Coordinating Board and the Bicycle/Pedestrian Advisory Board for review and comment."

If you have any questions concerning this matter, please do not hesitate to contact Marlie Sanderson, AICP, Director of Transportation Planning at 352.955.2200, extension 103.

Sincerely,

Lauren Poe, Chair

Metropolitan Transportation Planning Organization

for the Gainesville Urbanized Area

xc: Jim Knight, Florida Department of Transportation District 2 Urban Planning Administrator James Green, Florida Department of Transportation District 2 Urban Planning Supervisor Jerry Ausher, Florida Department of Transportation District 2 Traffic Operations Engineer



Florida Department of Transportation

RICK SCOTT GOVERNOR 1109 S. Marion Avenue Lake City, Florida 32025-5874 JIM BOXOLD SECRETARY

February 11, 2015

Mr. Lauren Poe, Chair Metropolitan Transportation Planning Organization North Central Florida Regional Planning Council 2009 NW 67th Place Gainesville, Florida 32653

RE: Safety and Access Management Concerns – S.R. 26, S.R. 26A, and S.R. 121

Dear Chairman Poe:

Thank you for your February 3, 2015 letter regarding the intersections of S.R. 121 with S.R. 26 and S.R. 26A. The Florida Department of Transportation's Safety Office has selected a consultant to conduct a study of this location. The study will include the identification and development of both safety and operational countermeasures. As a part of the study, we will evaluate the feasibility and cost of installing a flashing sign before the hill on northbound S.R. 121 south of S.R. 26A to warn motorists of significant traffic congestion as a potential countermeasure.

We anticipate the study will be completed in four to six months. A copy of the completed study will be forwarded to the Alachua County Transportation Disadvantaged Coordinating Board and the Bicycle/Pedestrian Advisory Board for their review.

If you have any questions regarding the study, please contact Rodney Cooper, District Traffic Safety Program Engineer, at (904) 360-5629.

Sincerely,

Greg Evans
District Two Secretary

Diez Grow

RECEIVED

FEB 1 7 2015

NORTH CENTRAL FLORIDA REGIONAL PLANNING COUNCIL

 Jerry Ausher, P.E., District Traffic Operations Engineer Rodney Cooper, P.E., District Traffic Safety Program Engineer



Alachua • Bradford

Columbia • Dixie • Gilchrist

Hamilton • Lafayette • Madison

Suwannee • Taylor • Union Counties

North Central Florida Regional Planning Council

2009 NW 67th Place, Gainesville, FL 32653-1603 • 352.955.2200

July 27, 2015

TO:

Metropolitan Transportation Planning Organization for the Gainesville Urbanized Area

FROM:

Marlie Sanderson, AICP, Director of Transportation Planning

SUBJECT:

Transportation Disadvantaged Program Coordinating Board Appointment

STAFF RECOMMENDATION

Appoint Ms. Lisa Hogan as the voting Private Transit Industry Representative on the Alachua County Transportation Disadvantaged Coordinating Board.

BACKGROUND

According to Rule 41-2.012 of the Florida Administrative Code, the Metropolitan Transportation Planning Organization for the Gainesville Urbanized Area, serving as the Designated Official Planning Agency for Alachua County, is responsible for appointing members to the Alachua County Transportation Disadvantaged Coordinating Board. The Metropolitan Transportation Planning Organization received the attached application for membership on the Alachua County Transportation Disadvantaged Coordinating Board. The Metropolitan Transportation Planning Organization received one application for this position on the Board.

TRANSPORTATION DISADVANTAGED COORDINATING BOARD
MEMBERSHIP APPLICATION
Name: Lisa Hogan / Right Path Transport
Address: 5218 SW 34th St.
City/State/Zip Code Gaines ville, FL 32608
County: Alachua
Phone Number: 352-575-8309
E-Mail Address: lisaphagan a gmail. com
Signature Line Hope
Date: 6-15-15
Representing (check position(s) you are applying for):
CITIZEN ADVOCATE Voting Alternate Qualifications: A resident who is concerned about the needs of disadvantaged individuals.
CITIZEN ADVOCATE -USER Voting Alternate Qualifications: A resident who uses the transportation disadvantaged system.
PERSONS WITH DISABILITIES Voting Alternate REPRESENTATIVE Qualifications: A person with a disability representing the disabled in the county.
<u>Oualifications:</u> A person over sixty years of age representing the elderly in the county.
CHILDREN AT RISK Qualifications: A local representative for children at risk. Alternate
MEDICAL COMMUNITY: Qualifications: A local representative of the medical community. Alternate
PRIVATE TRANSIT INDUSTRY: Voting Alternate Qualifications: An experienced representative of the local private for profit transportation industry.
complete and return to

Please complete and return to:

North Central Florida Regional Planning Council 2009 N.W. 67 Place Gainesville, FL 32653-1603





Alachua • Bradford

Columbia • Dixie • Gilchrist

Hamilton • Lafayette • Madison

Suwannee • Taylor • Union Counties

North
Central
Florida
Regional
Planning
Council

2009 NW 67th Place, Gainesville, FL 32653-1603 • 352.955.2200

July 27, 2015

TO:

Metropolitan Transportation Planning Organization for the Gainesville Urbanized Area

FROM:

Marlie Sanderson, AICP, Director of Transportation Planning

SUBJECT:

Transportation Disadvantaged Program-Resolution of Appreciation

RECOMMENDATION

Approve the attached resolution of appreciation for Mr. Andrew Singer.

BACKGROUND

The attached resolution of appreciation is regarding Florida's Transportation Disadvantaged Program established by Chapter 427, Florida Statutes. Mr. Andrew Singer served as the Florida Agency for Health Care Administration Representative on the Alachua County Transportation Disadvantaged Coordinating Board since December 2011.

If you have questions concerning this matter, please do not hesitate to contact me.

Attachment

RESOLUTION

WHEREAS, Andrew Singer served as the Florida Agency for Health Care Administration Representative on the Alachua County Transportation Disadvantaged Coordinating Board since December 2011; and

WHEREAS, Andrew Singer ably discharged his duties as the Florida Agency for Health Care Administration Representative on the Alachua County Transportation Disadvantaged Coordinating Board:

NOW, THEREFORE, BE IT RESOLVED: That the members and staff of the Metropolitan Transportation Planning Organization for the Gainesville Urbanized Area do hereby express their appreciation to Andrew Singer for the dedicated service he rendered to the Alachua County Transportation Disadvantaged Coordinating Board, and for his concern for the transportation disadvantaged needs of Alachua County and the State of Florida; and

BE IT FURTHER RESOLVED: That this expression of appreciation be spread upon the minutes of the Metropolitan Transportation Planning Organization for the Gainesville Urbanized Area for all citizens of the community to view and recognize the accomplishments and service of Andrew Singer.

Robert Hutchinson, Chair

ADOPTED BY THE METROPOLITAN TRANSPORTATION PLANNING ORGANIZATION FOR THE GAINESVILLE URBANIZED AREA

August 3, 2015
Date



Alachua • Bradiore

Columbia • Dixie • Gilchrist

Hamilton • Lafayette • Madison

Suwannee • Taylor • Union Counties

2009 NW 67th Place, Gainesville, FL 32653-1603 • 352.955.2200

May 22, 2015

North

Central

Florida

Regional Planning Council

TO:

Metropolitan Transportation Planning Organization for the Gainesville Urbanized Area

FROM:

Marlie Sanderson, AICP, Director of Transportation Planning

SUBJECT:

Transportation Disadvantaged Program - Status Report

RECOMMENDATION

No action required. This agenda item is for information only.

BACKGROUND

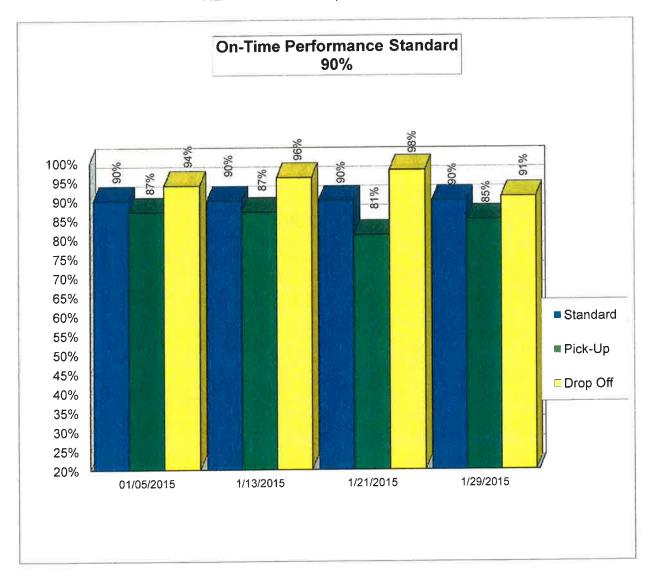
Attached are the following reports:

- 1. Alachua County Transportation Disadvantaged Service Plan Standards Report:
 - On-time performance
 - Complaints
 - Call hold time
 - Accidents
 - Roadcalls
- 2. MV Transportation Operations Report July 2014 June 2015.

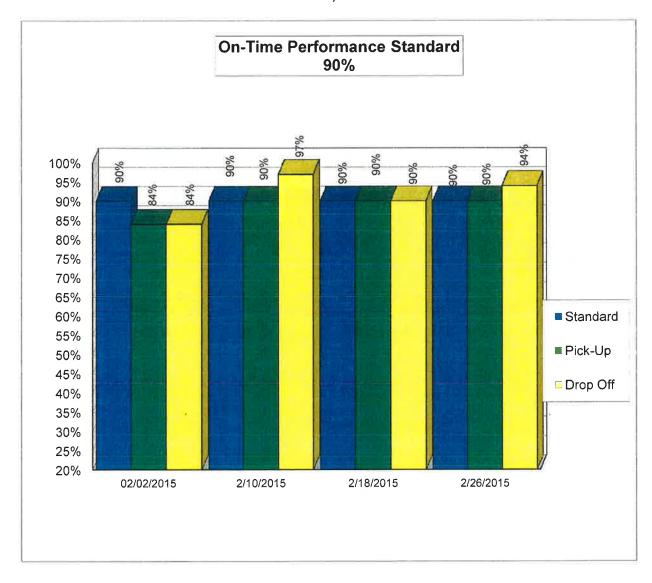
Attachments

t:\lynn\td2015\alachua\memos\mtpostataug.docx

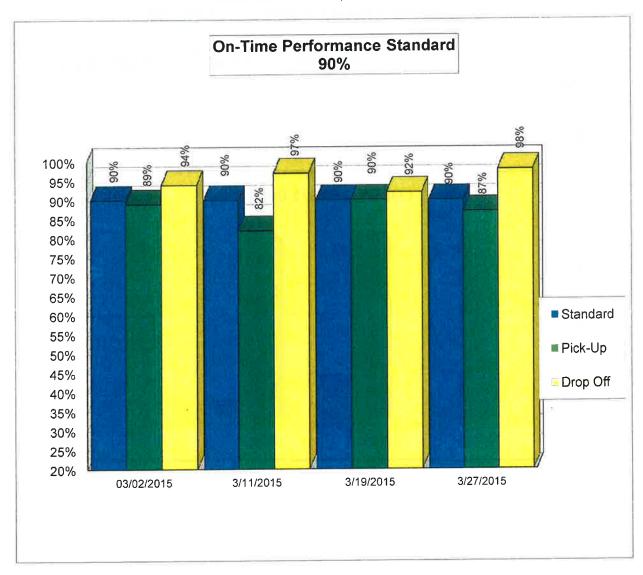
TRANSPORTATION DISADVANTAGED SERVICE PLAN (TDSP) STANDARDS ALACHUA COUNTY, JANUARY 2015



TRANSPORTATION DISADVANTAGED SERVICE PLAN (TDSP) STANDARDS ALACHUA COUNTY, FEBRUARY 2015



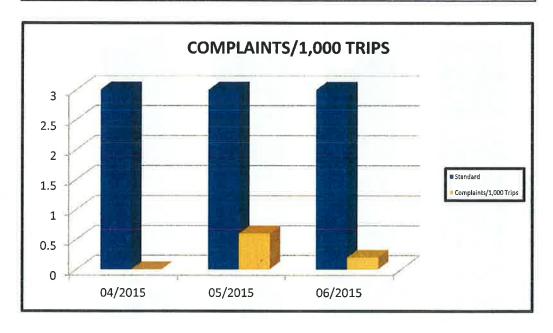
TRANSPORTATION DISADVANTAGED SERVICE PLAN (TDSP) STANDARDS ALACHUA COUNTY, MARCH 2015



TRANSPORTATION DISADVANTAGED SERVICE PLAN (TDSP) STANDARDS

ALACHUA COUNTY, APRIL - JUNE 2015

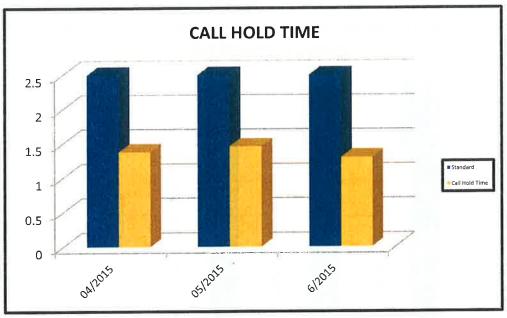
MONTH	STANDARD	COMPLAINTS/1,000 TRIPS
04/2015	3	0
05/2015	3	0.6
06/2015	3	0.2



\\I\p\td06\alachua\tdtf.123

TRANSPORTATION DISADVANTAGED SERVICE PLAN (TDSP) STANDARDS ALACHUA COUNTY, APRIL - JUNE 2015

MONTH	STANDARD	CALL HOLD TIME
04/2015	2.5	1.38
05/2015	2.5	1.46
6/2015	2.5	1.30

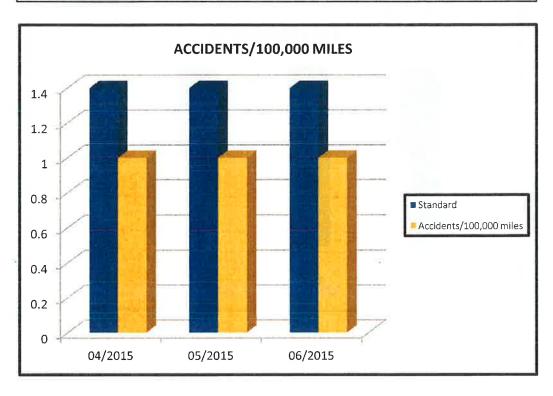


\\I\p\td06\alachua\tdtf.123

TRANSPORTATION DISADVANTAGED SERVICE PLAN (TDSP) STANDARDS

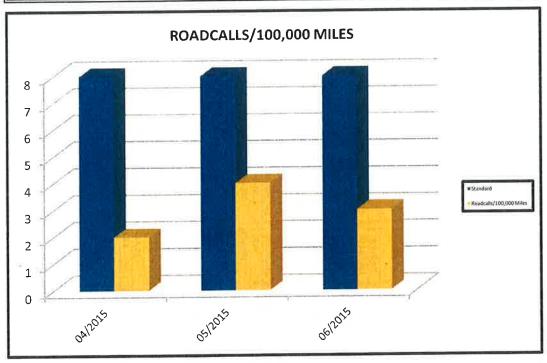
ALACHUA COUNTY APRIL - JUNE 2015

MONTH	STANDARD	ACCIDENTS/100,000 MILES
04/2015	1.4	1
05/2015	1.4	1
06/2015	1.4	1



TRANSPORTATION DISADVANTAGED SERVICE PLAN (TDSP) STANDARDS ALACHUA COUNTY, APRIL - JUNE 2015

MONTH	STANDARD	ROADCALLS/100,000 MILES
04/2015	8	2
05/2015	8	4
06/2015	8	3



2014-2015 OPERATING DATA	Jul-14	Aug-14	Sep-14	Oct-14	Nov-14	Dec-14	Jan-15	Feb-15	Mar-15	Apr-15	May-15	Jun-15
Total No Trips Invoiced	8,310	8,264	9,179	9,515	7,812	7,542	8.456	8.149	8,553	9,025	8,633	8,252
FCTD Medicaid	964	545	457	515	419	418	436	382	0	0		0
HMO Medicaid (Access to Care)	767	895	1.805	1,660	1,511	912		1,423	1,792	2,052	2,107	2,012
HMO Medicaid (MTM)				0	0	0		0	135	215	233	237
TD Trust Fund Alachua	1,507	1,528	1,534	1,463	1,472	1,405	1,535	1,559	1,558	1,486	1,478	1,448
ADA	4,379	4,450	4,438	4,869	3,810	4,079	4,100	4,118	4,369	4,427	4,008	4,116
NFG - 5317	119	104	129	126	110	150		0	0	0		0
CICO - 5311	123	146		220	91	157	0	0	49	114	151	122
E&D 5310				0	0	0		117	142	119	118	76
County of Alachua, FGPA, RSVP	411	569	591	602	297	317	501	510	470	578	510	216
Elder Care	40		42	60	53	104	50	40	38	34	28	25
Bus Passes TD	0	0		0	0	0	0	0	0	0	0	23
Purchased Transportation						- i			,			
FCTD Medicaid	\$ 45,603,42	\$ 45,603.42	\$45,603.42	\$ 16,809,76	\$ 18,636.00	\$ 18,636.00	\$ 18,636.00	\$18,636,00	\$ -	\$ -	\$ -	\$ -
HMO Medicaid (Access to Care)	\$ 26,418.79	\$ 30,850.61		\$ 54.977.11	\$ 54,088.95	\$ 32,115.90	\$ 45,278.51	43.988	45,997	52,296	\$54,490.50	\$51,963,70
HMO Medicaid (MTM)	7		4 00/0 101 17	\$ -	\$ -	\$	\$ -			\$ 4,056.86	\$4,484.00	\$3,698.00
TD Trust Fund Alachua	\$ 56,058.79	\$ 55,756.65	\$ 55,756,51	\$ 55.757.82	\$ 54,972.84	\$ 53,515.26	\$ 52.611.15	\$ 52,842.21		\$ 50,205.61	\$ 50,141.89	\$ 50,222.19
ADA	\$ 116,473.93	\$ 118,302.91		\$ 133,814.02	\$ 105,094,95	\$ 112.248.57		\$ 112,900.69		\$ 121,939.26		\$ 113,403.18
NFG - 5317	\$ 3,160.20	\$ 2,754.42		\$ 3,482.73	\$ 3,070.95	\$ 4,098.15	\$ -	\$ -	\$ -	\$ -	\$ -	\$ -
CICO - 5311	\$ 3,170.72	\$ 3,870.65		\$ 6,645.84	\$ 2,712.95	\$ 4,511.60	\$ -	Ś -	\$.	\$ -	\$ 5,097.28	\$ 3,721.19
E&D 5310	\$ 3,275.72	V 5,0,0,03	\$ 4,501.E5	\$ 0,043.04	\$ -	\$ -,511.00		\$ 3,282,83	\$ 3.821.16		9 3,037120	
County of Alachua, FGPA, RSVP	\$ 15,661.70	\$ 18,782.37	\$ 18,708,75	\$ 20,933.28	\$ 10,130.67	\$ 10.812.87	\$ 18,020.25	\$ 18,194.22		\$ 20,580.21	\$ 18,194.22	\$ 8,077.20
Elder Care	\$ 1,364.00		\$ 1,432.20	\$ 2,046,00	\$ 1,807.30	\$ 3,546.40	\$ 1,782.00	\$ 1,425.60	\$ 1,354.32		\$ 997.92	\$ 891.00
Bus Passes Total MED and TD	\$ -	\$ -	\$ -	\$ -	\$ -	\$ -	\$ -	\$ -	\$ 1,554.52	S -	S -	\$ -
Total Dollars Invoiced	\$ 267,911.30	\$ 276,841.73	\$ 306,502,49	\$ 294,466,56	\$ 250,514.61	\$ 239,484.75	\$ 255,154.39	\$ 221,269,72	\$ 245.321.44	\$ 257,241.77		\$ 234,154.49
Total Expenses	\$ 241,184.00	\$ 242,097.00	\$ 254,037.73	\$ 276,189.00	\$ 235,937.00	\$ 264,219.00	\$ 223,036.00	\$ 221,570.00		\$ 227,392.00	\$ 242,529.00	\$ 201,808.00
Average Cost Per Trip	\$ 29.02	\$ 29.30		\$ 29.03	\$ 30.20	\$ 35.03	\$ 26.38					\$ 24.46
Total Vehicle Miles	122,485	124,973	131,078	112,713	109,529	116,048	114,520	111,336	114,725	118,250	115,087	115.950
Total Vehicle Hours	5,364	6,716	6,000	7,430	5,271	5,964	5,661	6,472	7,004	7,235	6,669	6,694
Avg Miles per Trip	15	15	14	12	14	15		14	13	13	13	14
Avg Cost Per Mile	\$1.97	\$1.94	\$1.94	\$2.45	\$2.15	\$2.28	\$1.95	\$1.99	\$2.06	\$1.92	\$2.11	\$1.74
Avg Cost Per Hour	\$44.96	\$36.05	\$42.34	\$37.17	\$44.76	\$44.30	\$39.40	\$34.24	\$33.76	\$31.43	\$36.37	\$30.15
Number of No Shows	525	619	581	631	576	650	525	544	639	655	591	544
Number Trips Denied	0	0	0		0	0	0	0	0	0.00	0	0
No Accidents	0	1	2	1	1	0	0	1	1	1	1	1
No RoadCalls	4	5	3	4	5	2	2	4	4	2	4	3
Telephone Calls Rec'd	9,988	13,079	15,477	5,931	11,416	6,081	10,209	15,231	17.093	17,255	11,730	13,766
Avg. Telephone On-Hold Time	1.3	1.23	1.25	1.2	1.12	1.11	1.15	1.18	1.28	1.38	1.46	1.3





RICK SCOTT GOVERNOR 1109 South Marion Avenue, MS 2000 Lake City, Florida 32025-5874 JIM BOXOLD SECRETARY

May 12, 2015

RECEIVED

MAY 18 2015

Mr. Lauren Poe, Chair Metropolitan Transportation Planning Organization North Central Florida Regional Planning Council 2009 NW 67th Place Gainesville, Florida 32653-5847 NORTH CENTRAL FLORIDA REGIONAL PLANNING COUNCIL

RE: State Road 24 (Waldo Road) Pedestrian Safety

Dear Chairman Poe:

Thank you for your April 22, 2015 letter regarding pedestrian safety on State Road 24 (Waldo Road) from East University Avenue to NE 39th Avenue. Based on your request, the Department will be conducting a pedestrian safety and speed study of this area. These studies will take four to six months for our consultant and in-house personnel to complete. Once the studies are completed, we will inform you of our recommendations.

If you have any questions regarding these studies, please contact Rodney Cooper, District Traffic Safety Program Engineer, at (904) 360-5629.

Sincerely,

Greg Evans

District 2 Secretary

cc: Jerry Ausher, P.E., District Traffic Operations Engineer Rodney Cooper, P.E., District Traffic Safety Program Engineer





RICK SCOTT GOVERNOR 1109 South Marion Avenue Lake City, FL 32025-5874 JIM BOXOLD SECRETARY

June 19, 2015

Mr. Robert Hutchinson, Chair Metropolitan Transportation Planning Organization North Central Florida Regional Planning Council 2009 NW 67th Place Gainesville, Florida 32653-5847

RE: Open (Active) Streets Program

Dear Chairman Hutchinson:

Thank you for your June 4, 2015 letter regarding the Department's support for local Open Street or Ciclovia events. The intent of these events is to help local communities promote safe and healthy active living by converting busy roads into fun and walkable zones.

The Department, through the Florida's Pedestrian and Bicycle Focused Initiative, offered to provide maintenance of traffic (MOT) support for Open Streets or Ciclovia events that occurred on the State Highway System for a period of one year (October 2014 to September 2015). The intent was to help local communities establish the events during the first year with the expectation that future events would be self-sustaining. At this time the Department does not have any plans to extend the MOT support for these events beyond September 2015.

If you have any additional questions, please contact Rodney Cooper, District Traffic Safety Program Engineer, at (904) 360-5629 or rodney.cooper@dot.state.fl.us.

Sincerely,

Greg Evans

District Two Secretary

RECEIVED

JUN 2 4 2015

NORTH CENTRAL FLORIDA REGIONAL PLANNING COUNCIL

cc:

Jerry Ausher, P.E., District Traffic Operations Engineer Jim Hannigan, P.E., District Maintenance Engineer



RICK SCOTT GOVERNOR 1109 S. Marion Avenue Lake city, FL 32025-5874 JIM BOXOLD SECRETARY

June 19, 2015

Mr. Robert Hutchinson, Chair Metropolitan Transportation Planning Organization North Central Florida Regional Planning Council 2009 NW 67th Place Gainesville, Florida 32653-5847

RE: State Road 26 (University Avenue) Speed Limit

Dear Chairman Hutchinson:

Thank you for your June 4, 2015 letter in which the MTPO forwarded an approved motion to:

"request that the Florida Department of Transportation consider lowering the speed limit on SR 26/ University Avenue (from Gale Lemerand Drive east to Waldo Road) overall, during specific times of the weekday and during special events."

The current posted speed limit on University Avenue is 30 MPH from Gale Lemerand Drive east to East 4th Street, where it increases to 35 MPH easterly to Waldo Road. The Department will review these limits to make sure they are appropriate.

At this time, the Department is not currently utilizing variable (adaptive) or variable (specific time) speed limits on arterial roadways. During special events, such as home game days, the City of Gainesville already has game day signal timing patterns in place to efficiently get traffic to and from the event. The Traffic Management Center has the ability to make adjustments to signal timing to react to both planned and emergency situations.

The Department has been evaluating the use of variable speed limits on Interstates. These systems utilize real time traffic speed and volume detection, weather information, accident and congestion information to determine the optimal and appropriate speeds for drivers. The Department requires that any variable speed limit be reviewed and accepted by a human operator prior to posting the speed limit on the roadside sign. This along with the need for law enforcement presence can make these deployments cost prohibitive. As more data is acquired on these deployments, other locations may be considered in the future.

If you have any questions, please contact Jerry Ausher, P.E., District Traffic Operations Engineer, at (904) 360-5630.

Sincerely,

Greg Evans

District Two Secretary

Jerry Ausher, P.E., District Traffic Operations Engineer

RECEIVED

JUN 2 4 2015

NORTH CENTRAL FLORIDA
REGIONAL PLANNING COUNCIL

Meeting

Agenda

Enclosures



Columbia • Dixie • Gilchrist

Hamilton • Lafayette • Madison

Suwannee • Taylor • Union Counties

2009 NW 67th Place, Gainesville, FL 32653-1603 • 352.955.2200

July 27, 2014

Council

North

Central

Florida

Regional Planning

TO:

Metropolitan Transportation Planning Organization (MTPO)

FROM:

Marlie Sanderson, AICP, Director of Transportation Planning

SUBJECT:

Transportation Improvement Program Amendment-Roll Forward Projects

MTPO STAFF RECOMMENDATION

Amend the Transportation Improvement Program to roll forward funding into Fiscal Year 2015/2016 for the projects identified in Exhibit 1.

BACKGROUND

The Florida Department of Transportation (FDOT) is requesting that the MTPO amend its Transportation Improvement Program to roll forward funding from Fiscal Year 2014/2015 to Fiscal Year 2015/2016 for the projects shown in Exhibit 1. This amendment is needed because these projects were not committed by June 30, 2015- the end of the state fiscal year.

Each year, funds for some federally-funded projects are rolled forward into the next fiscal year because of the difference between the federal and state fiscal years. The federal fiscal year is from October 1st to September 30th each year, while the state fiscal year is from July 1st to June 30th.



RICK SCOTT GOVERNOR Jacksonville Urban Office – MS 2806 2198 Edison Avenue Jacksonville, FL 32204-2730

JIM BOXOLD SECRETARY

Transmitted Electronically – July 21, 2015

Mr. Marlie Sanderson, AICP Director of Transportation Planning North Central Florida Regional Planning Council 2009 NW 67th Place Gainesville, FL 32653-1053

Re: FDOT Roll-Forward Amendment request for the Gainesville MTPO Transportation Improvement Program for FY 2015/16 – FY 2019/10

Dear Mr. Sanderson,

The Florida Department of Transportation requests placement on the agendas of the August 3rd meeting of the Gainesville Metropolitan Transportation Planning Organization to amend to the Transportation Improvement Program (TIP) for FY 2016/16 – FY 2019/20 to include the annual Roll Forward Amendment. The Roll Forward report is attached as both a PFD and Excel file, for your convenience. This amendment should be processed in accordance with Chapter 5 of the MPO Program Management Handbook.

If you have any questions about this project or this amendment request please call me at (904) 360.5684.

Sincerely,

James M. Green

James M. Green

Gainesville MTPO / Alachua County Liaison

xc: Karin Charron, Becky Williams, Karen Taulbee

PAGE 1

GAINESVILLE MTPO

FLORIDA DEPARTMENT OF TRANSPORTATION OFFICE OF WORK PROGRAM MPO ROLLFORWARD REPORT

HIGHWAYS

DATE RUN: 07/02/2015 TIME RUN: 13.20.06 MBRMPOTP

HIGHWAYS

ITEM NUMBER:430395 1 DISTRICT:02 ROADWAY ID:26010000		PROJECT DESCRIP	rion:SR 25 (US 44 COU	1) AT CR 234/CH NTY:ALACHUA PROJECT LENG	DLOKKA BLVD UPDATE TH: .001MI	FLASHING BEACON	TYPE OF WORK:	TRAFFIC CONTROL IST/IMPROVED/ADI	*NON-SIS* DEVICES/SYSTEM DED: 4/ 0/ 0
FUND CODE	LESS THAN 2016	2016	2017	2018	2019	2020	GREA THAN 2020	i	ALL YEARS
PHASE: PRELIMINARY DIH TOTAL 430395 1 TOTAL PROJECT:	ENGINEERING /	RESPONSIBLE AGENCY: 0 2, 0 2, 0 2, 0 2,	701 701	0 0 0	0 0 0	0 0 0	0 0 0	0 0 0	2,701 2,701 2,701
ITEM NUMBER:434382 1 DISTRICT:02 ROADWAY ID:26070000		PROJECT DESCRIP	TION:SR 26 (NEWBI	ERRY RD) AT NW 9 NTY:ALACHUA PROJECT LENG			TYPE OF WORK: LANES EX	TRAFFIC SIGNAL V	*SIS* UPDATE DED: 0/ 0/ 0
FUND CODE	LESS THAN 2016	2016	2017	2018	2019	2020	GREA THAN 2020	T .	ALL YEARS
PHASE: PRELIMINARY DIH TOTAL 434382 1 TOTAL PROJECT:	ENGINEERING /	0 2,	: MANAGED BY FDOT 600 600 600	0 0 0	0 0 0	0 0 0	0 0 0	0 0 0	2,600 2,600 2,600
ITEM NUMBER:434394 1 DISTRICT:02 ROADWAY ID:26070000		PROJECT DESCRIF	TION:SR 26 (NEWB COV	ERRY RD) AT NW 5 JNTY:ALACHUA PROJECT LENC				TRAFFIC SIGNAL IIST/IMPROVED/AD	
FUND CODE	LESS THAN 2016	2016	2017	2018	2019	2020	GREZ THAN 2020	1	ALL YEARS
PHASE: PRELIMINARY DIH TOTAL 434394 1 TOTAL PROJECT:	ENGINEERING /	0 2,	: MANAGED BY FDOT 201 201 201	0 0	0 0 0	0 0 0	0 0 0	0 0 0	2,201 2,201 2,201
ITEM NUMBER:434395 1 DISTRICT:02 ROADWAY ID:26070000		PROJECT DESCRIE	PTION:SR 26 (NEWB CO	ERRY RD) AT NW : UNTY:ALACHUA PROJECT LEN				:TRAFFIC SIGNAL KIST/IMPROVED/AI	
FUND CODE	LESS THAN 2016	2016	2017	2018	2019	2020	THA		ALL YEARS
PHASE: PRELIMINARY DIH TOTAL 434395 1 TOTAL PROJECT:	Y ENGINEERING /	0 2,	: MANAGED BY FDO 201 201 201	r 0 0	0 0 0	0 0 0	0 0 0	0	2,201 2,201 2,201

GRAND TOTAL

FLORIDA DEPARTMENT OF TRANSPORTATION OFFICE OF WORK PROGRAM MPO ROLLFORWARD REPORT

DATE RUN: 07/02/2015 TIME RUN: 13.20.06 MBRMPOTP

227,203

HIGHWAYS

ITEM NUMBER:435890 1 DISTRICT:02 ROADWAY ID:26050000		PROJECT DESCRI	PTION: RECONSTRUCT CO	UNTY:ALACHUA	ALS ON SR 331 IN GTH: 1.998MI	ALACHUA CO.		WORK:TRAFFIC SIGNA	
FUND	LESS THAN 2016	2016	2017	2018	201	9	2020	GREATER THAN 2020	ALL YEARS
PHASE: PRELIMINARY	Y ENGINEERING / RE	ESPONSIBLE AGENC	Y: MANAGED BY FDOT						
DDR	•	0 200	,000	0	0	0	0	0	200,00
DIH	•		,000	0	0	0	0	0	2,00
DS			,000	0	0	0	0	0	15,00
TOTAL 435890 1	•		,000	0	0	0	0	0	217,00
TOTAL PROJECT:		0 217	,000	0	0	0	0	0	217,00
ITEM NUMBER:437354 1 DISTRICT:02 ROADWAY ID:26070000			PTION:SR 26 (NEWE	ERRY RD) FROM UNTY:ALACHUA PROJECT LE		69TH TERRACE		O ' WORK:ADD TURN LANE NES EXIST/IMPROVED/	
ITEM NUMBER:437354 1 DISTRICT:02 ROADWAY ID:26070000	LESS		PTION:SR 26 (NEWE	UNTY:ALACHUA		69TH TERRACE		NES EXIST/IMPROVED/ GREATER	*NON-SIS* (S) (ADDED: 3/ 0/ 1
ITEM NUMBER:437354 1 DISTRICT:02 ROADWAY ID:26070000 FUND	THAN	PROJECT DESCRI	PTION:SR 26 (NEWE CO	UNTY:ALÀCHUA PROJECT LE	GTH: .391MI		LA	NES EXIST/IMPROVED/ GREATER THAN	*NON-SIS* (S) (ADDED: 3/ 0/ 1
ITEM NUMBER:437354 1 DISTRICT:02 ROADWAY ID:26070000			PTION:SR 26 (NEWE	UNTY:ALACHUA				NES EXIST/IMPROVED/ GREATER	*NON-SIS*
ITEM NUMBER:437354 1 DISTRICT:02 ROADWAY ID:26070000 FUND CODE	THAN 2016	PROJECT DESCRI	PTION:SR 26 (NEWE CO	UNTY:ALACHUA PROJECT LE 2018	GTH: .391MI		LA	NES EXIST/IMPROVED/ GREATER THAN	*NON-SIS* (S) (ADDED: 3/ 0/ 1
ITEM NUMBER:437354 1 DISTRICT:02 ROADWAY ID:26070000 FUND	THAN 2016	PROJECT DESCRI	PTION:SR 26 (NEWE CO	UNTY:ALACHUA PROJECT LE 2018	GTH: .391MI		LA	NES EXIST/IMPROVED/ GREATER THAN	*NON-SIS* (S) ADDED: 3/ 0/ 1 ALL YEARS
ITEM NUMBER:437354 1 DISTRICT:02 ROADWAY ID:26070000 FUND CODE PHASE: PRELIMINAR' DIH	THAN 2016	PROJECT DESCRI	PTION:SR 26 (NEWE CO	UNTY:ALACHUA PROJECT LE 2018	GTH: .391MI		LA	NES EXIST/IMPROVED/ GREATER THAN	*NON-SIS* (S) (ADDED: 3/ 0/ 1 ALL YEARS
ITEM NUMBER:437354 1 DISTRICT:02 ROADWAY ID:26070000 FUND CODE PHASE: PRELIMINAR DIH TOTAL 437354 1 TOTAL PROJECT:	THAN 2016	PROJECT DESCRI 2016 ESPONSIBLE AGENCY 0	2017 Y: MANAGED BY FDO: 500 500	UNTY:ALACHUA PROJECT LE 2018	GTH: .391MI		LA	NES EXIST/IMPROVED/ GREATER THAN	*NON-SIS* (S) (ADDED: 3/ 0/ 1 ALL YEARS
ITEM NUMBER:437354 1 DISTRICT:02 ROADWAY ID:26070000 FUND CODE PHASE: PRELIMINAR	THAN 2016	PROJECT DESCRI 2016 ESPONSIBLE AGENCY 0 0 0 0 227	2017 Y: MANAGED BY FDO:	UNTY:ALACHUA PROJECT LE 2018	GTH: .391MI		LA	NES EXIST/IMPROVED/ GREATER THAN	*NON-SIS* (S) (ADDED: 3/ 0/ 1

227,203

0

0

14 Jan 1990

0

2015 Roll Forward Report- Gainesville Metropolitan Area

					Fund	Responsible		Pre-						Post-	
Item No.	Description	Work Mix	Length	Phase	Code	Agency	SIS	2016	2016	2017	2018	2019	2020	2020	All Years
		Traffic Control Devices/System	0.001	PE	DIH	FDOT	Non-SIS	0	2,701	0	0	0	0	0	2,701
	SR 26 (Newberry Rd) at NW 98 St	Traffic Signal Update	0.008	PE	DIH	FDOT	SIS	0	2,600	0	0	0	0	0	2,600
	SR 26 (Newberry Rd) at NW 57 St	Traffic Signal Update	0.005	PE	DIH	FDOT	Non-SIS	0	2,201	0	0	0	0	0	2,201
	SR 26 (Newberry Rd) at NW 55 Terrace	Traffic Signal Update	0.004	PE	DIH	FDOT	Non-SIS	0	2,201	0	0	0	0	0	2,201
	Reconstruct 5 Traffic Signals on SR 331 in Alachua Co.	Traffic Signal Update	1.998	PE	DDR	FDOT	SIS	0	200,000	0	0	0	0	0	200,000
	Reconstruct 5 Traffic Signals on SR 331 in Alachua Co.	Traffic Signal Update	1.998	PE	DIH	FDOT	SIS	0	2,000	0	0	0	0	0	2,000
	Reconstruct 5 Traffic Signals on SR 331 in Alachua Co.	Traffic Signal Update	1.998	PE	DS	FDOT	SIS	0	15,000	0	0	0	0	0	15,000
	SR 26 (Newberry Rd) from NW 75 STt to NW 69 Terrace	Add Turn Lane(s)	0.391	PE	DIH	FDOT	Non-SIS	0	500	0	0	0	0	0	500





Alachua • Bradford

Columbia • Dixie • Gilchrist

Hamilton • Lafayette • Madison

Suwannee • Taylor • Union Counties

2009 NW 67th Place, Gainesville, FL 32653-1603 • 352.955.2200

July 27, 2015

TO:

Metropolitan Transportation Planning Organization for the Gainesville Urbanized Area

FROM:

Marlie Sanderson, AICP, Director of Transportation Planning

SUBJECT:

Complete Streets

STAFF RECOMMENDATION

No action required. This agenda item is for information only.

BACKGROUND

The Metropolitan Transportation Planning Organization for the Gainesville Urbanized Area has invited Florida Department of Transportation District One Secretary Billy Hattaway to make a presentation concerning FDOT's "Complete Streets" Policy (see Exhibit 1). Exhibit 2 contains background information on Secretary Hattaway.

EXHIBIT 1



Florida Department of Transportation

RICK SCOTT GOVERNOR 605 Suwannee Street Tallahassee, FL 32399-0450 ANANTH PRASAD, P.E. SECRETARY

POLICY

Effective: September 17, 2014

Office: Design Director Topic No.: 000-625-017-a

COMPLETE STREETS

It is the goal of the Department of Transportation to implement a policy that promotes safety, quality of life, and economic development in Florida. To implement this policy, the Department will routinely plan, design, construct, reconstruct and operate a context-sensitive system of "Complete Streets." While maintaining safety and mobility, Complete Streets shall serve the transportation needs of transportation system users of all ages and abilities, including but not limited to:

Cyclists

Motorists

Transit riders

Freight handlers

Pedestrians

The Department specifically recognizes Complete Streets are context-sensitive and require transportation system design that considers local land development patterns and built form. The Department will coordinate with local governments, Metropolitan Planning Organizations, transportation agencies and the public, as needed to provide Complete Streets on the State Highway System, including the Strategic Intermodal System.

This **Complete Streets Policy** will be integrated into the Department's internal manuals, guidelines and related documents governing the planning, design, construction and operation of transportation facilities.

Ananth Prasad, P.E.

Secretary

EXHIBIT 2


Bio for Billy Hattaway

Billy Hattaway, P.E. is the District Secretary for District One of the Florida Department of Transportation. He has over 35 years of transportation and program management experience with the Florida Department of Transportation and private sector. He has a bachelor's degree in Civil Engineering Technology from Wentworth Institute of Technology and a MBA from Florida State University.

In addition to his responsibilities as District Secretary, he is the champion for the Department's Pedestrian and Bicycle Focused Initiative to improve pedestrian and bicyclist safety in the state of Florida. He is also the Chair for Bike/Walk Central Florida, a non-profit organization dedicated to safety for pedestrians and bicyclists.

His professional experience includes transportation planning, street design, safety and traffic analysis for a wide variety of transportation projects including redevelopment, transit oriented development and master plan charrette projects to create walkable, bike and transit friendly communities.

Hattaway was recently recognized by Governing Magazine as a 2014 Public Official of the Year, and by the Florida Chapter of the Congress for the New Urbanism with the John Nolen award for his leadership on the Department's bicycle/pedestrian safety and Complete Streets initiatives.





North Central Florida Regional Planning Council

Alachua • Bradford
Columbia • Dixie • Gilchrist
Hamilton • Lafayette • Madison
Suwannee • Taylor • Union Counties

2009 NW 67th Place, Gainesville, FL 32653-1603 • 352.955.2200

July 27, 2015

TO:

Metropolitan Transportation Planning Organization for the Gainesville Urbanized Area

FROM:

Marlie Sanderson, AICP, Director of Transportation Planning

SUBJECT:

List of Priority Projects

JOINT RECOMMENDATION

The Bicycle/Pedestrian Advisory Board, Citizens Advisory Committee, Technical Advisory Committee and MTPO staff all recommend approval of the Fiscal Years 2017 to 2021 List of Priority Projects.

BACKGROUND

Each year, the MTPO develops recommended transportation priorities for projects that are needed, but not currently funded (or fully-funded). This information is used by the Florida Department of Transportation each fall to develop its <u>Tentative Five Year Work Program</u>.

A full color copy of the draft List of Priority Projects can be viewed at the following website link:

http://ncfrpc.org/mtpo/FullPackets/LOPP15dft.pdf





Serving

Alachua • Bradford

Columbia • Dixie • Gilchrist

Hamilton • Lafayette • Madison

Suwannee • Taylor • Union Counties

2009 NW 87th Place, Gainesville, FL 32853-1803 • 352.955.2200

July 27, 2015

TO:

Metropolitan Transportation Planning Organization for the Gainesville Urbanized Area

FROM:

Marlie Sanderson, AICP, Director of Transportation Planning

SUBJECT:

Year 2040 Long Range Transportation Plan Update-

Needs Plan Project Rankings

JOINT RECOMMENDATION

The Bicycle/Pedestrian Advisory Board, Citizen Advisory Committee, Technical Advisory Committee and Staff recommend that the MTPO accept the project rankings as a completed planning document.

BACKGROUND

In order to receive federal and state funds for transportation projects, the adopted Year 2035 Long Range Transportation Plan must be updated to the Year 2040 by October 27, 2015. At the June 1, 2015 meeting, the Metropolitan Planning Organization Advisory Council Governing Board adopted the Year 2040 Needs Plan. This Plan is defined as:

"a list of transportation projects that are necessary to meet identified future transportation demand or advance the goals, objectives and policies of the Metropolitan Transportation Planning Organization for the urbanized area, the region and the state."

At the August 3, 2015 meeting, the MTPO's consultant, Mr. Wiatt Bowers, Atkins Senior Project Manager, will discuss information that ranks projects in the Year 2040 Needs Plan. Attached are the following Exhibits for this agenda item-

Exhibit 1 adopted vision statement, principles and strategies;

Exhibit 2 adopted Year 2040 Needs Plan map;

Exhibit 3 Year 2040 Needs Plan- ownership and funding category eligibility information;

Exhibit 4 Table 1- Gainesville Metropolitan Area Capacity Program Estimates;

Exhibit 5 Evaluation Criteria/Scoring/Weighting information;

Exhibit 6 Year 2040 Needs Plan- Project Scoring information;

Exhibit 7 Year 2040 Roadway Projects- Scoring information;

Exhibit 8 Powerpoint Presentation Slides;

Exhibit 9 Tables 1, 2 and 3- Top Ranked Eligible Projects; and

Exhibit 10 Project Endorsement Emails/Position Statement/Letters

Vision Statement [MAP-21- Subsection (a) (1)]

A transportation system that is safe and efficient, serves the mobility needs of people and freight, and fosters economic prosperity while minimizing transportation-related fuel consumption and air pollution.

Principles [MAP-21 (h) (1)] and Strategies

Principle 1: Support economic vitality

- Strategy 1.1 Support transportation projects that promote economic development.
- Strategy 1.2 Consider capacity enhancement projects that allow for the expansion of existing commercial centers.
- Strategy 1.3 Support projects that improve connectivity to existing or planned economic centers.

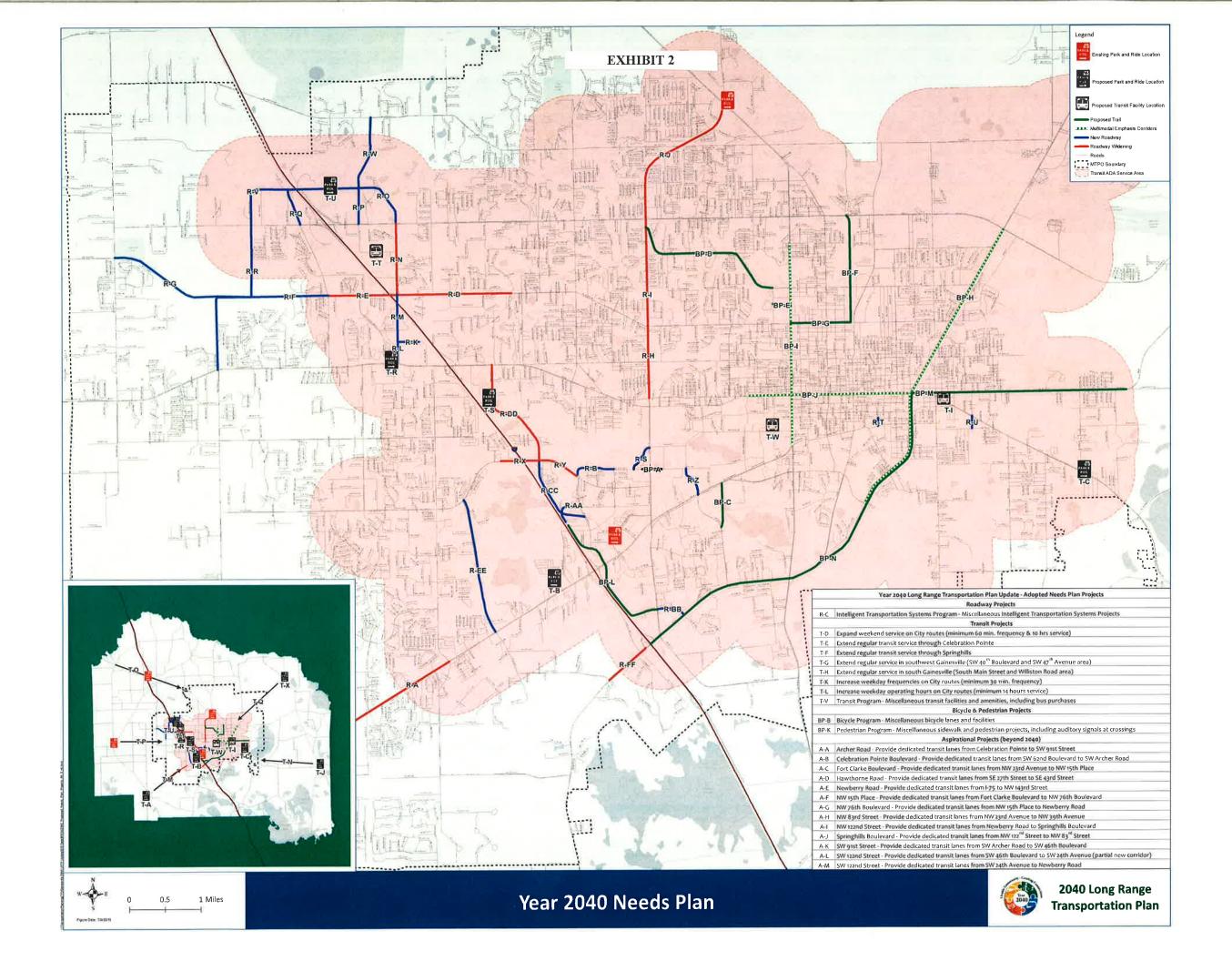
Principle 2: Increase safety and security for motorized and nonmotorized users

- Strategy 2.1 Support projects that increase safety for all users, such as improved access management to reduce crashes, variable message signs to warn motorists of unsafe conditions, provision of sidewalks, transit bicycle facilities and late night transit services to deter drunk driving.
- Strategy 2.2 Implement techniques and road design to reduce fatalities and serious injuries from common intersection crashes and lane departures.
- Strategy 2.3 Support projects that increase security for all users of transit, such as adequate lighting at bus stops, equipment on buses and transit facilities to monitor/prevent harmful activity and adequate bicycle parking facilities.
- Strategy 2.4 Encourage development of alternative fuel sources and multimodal infrastructure to provide continuing transportation services in the event of scarcity.
- Strategy 2.5 Coordinate with appropriate agencies to accommodate incident management and emergency management.

Principle 3: Increase the accessibility and mobility of people and freight

- Strategy 3.1 Improve the level of service for roads using transportation system management strategies (such as computerized traffic signal systems, motorist information systems and incident management systems) and transportation demand management strategies (such as carpools, transit, bicycling, walking, telecommuting and flexible work schedules).
- Strategy 3.2 Encourage the construction of bus bays (turnouts) where possible.
- Strategy 3.3 Preserve the intended function of roads on the Florida Strategic Intermodal System for intercity travel and freight movement.
- Strategy 3.4 Expand transit service to improve accessibility, availability and competitiveness of transit as a viable travel option.

- Principle 4: Protect and enhance the environment, promote energy conservation, improve the quality of life and promote consistency between transportation improvements and State and local planned growth and economic development patterns
- Strategy 4.1 Support land use designations and encourage development plans that reduce vehicle miles traveled and are transit-supportive.
- Strategy 4.2 Develop and expand a network that provides multi-modal transportation opportunities for bicyclists and pedestrians.
- Strategy 4.3 Reduce adverse impacts of transportation on the environment, including habitat and ecosystem fragmentation, wildlife collisions and non-point source pollution.
- Strategy 4.4 Coordinate transportation and future land use decisions to promote efficient development patterns and a choice of transportation modes, consistent with local comprehensive plans.
- Principle 5: Enhance the integration and connectivity of the transportation system, across and between modes, for people and freight
- Strategy 5.1 Construct park-and-ride lots, transit intermodal centers and freight intermodal centers at appropriate locations.
- Strategy 5.2 Provide adequate sidewalks to all bus stops and bicycle racks on all buses.
- Principle 6: Promote efficient system management and operation
- Strategy 6.1 Develop a transportation system that disperses traffic throughout the local transportation grid rather than concentrating traffic on a few major roads.
- Strategy 6.2 Encourage the development and location of employment and service centers that reduce travel distances from residential areas and to transit services.
- Strategy 6.3 Continue to implement a coordinated traffic signal system plan to improve road efficiency and to maintain traffic flow.
- Principle 7: Emphasize the preservation of the existing transportation system
- Strategy 7.1 Direct sufficient resources to preserve existing transportation infrastructure.
- Strategy 7.2 Protect existing and future road rights-of-way from building encroachment.



Note		Venu 2040 Lang Dange Turnen extetion Disc Hadete Adapted Needs Disc Dusiests	EXHIBIT 3	State Highway	Surface Transportation	Transportation Alternatives	E:	stimated Total	Old
Proc. Archael - Volder to a planes from 1 (ower fisced to SW 100 ² Storet City		Year 2040 Long Range Transportation Plan Update - Adopted Needs Plan Projects	Ownership	System	Program	Program		Cost 243 563 800	ID
R-S Lil Ri Roud - "no-claime extension from Now 8g** "Errore to Voy 8g* Street County			State				<u>ې</u>		12
Recommendation Systems Program Miscrelinations intelligent Emapsoration Systems Projects Country	-						٠		
InDig No. 3g **Annex - Widen to a large from NV 3g * Service to							÷		
RE				<u> </u>	<u> </u>		÷ -		
RF No 1935 **Nemue — "Novalese extension from No 1946 **Street & No 2017 **Street					<u> </u>		÷		
Rec MV23 Newme					· · ·		-		
Ref		- Siege			<u> </u>		+		
Institute Inst			61 - 00-019/ib /00 8 C		· ·		-		
R-J NN yes "Street - Nove in extension from two yes 15,153,000 33 16.1 NN yes "Street Extension County					<u> </u>		-		
R.K INV. 76 [®] Boulevand – Involance actension from nearminar to NY 81 [®] Street Extension Country / \$ 3,365,200 3 R.M INV. 83 [®] Street. T-Vol Inno extension from New Free Mark 19 NY 81 [®] Piece Country / \$ 1,410,300 5 R.M INV. 83 [®] Street. T-Vol Inno extension from NY 15 [®] Disc to INV. 20 [®] Avenue Country / \$ 1,515,500 22 R.O INV. 83 [®] Street. T-Vol Inno extension from the Tom INV. 30 [®] Avenue to Springfills Boulevard Country / \$ 1,075,00.600 2 R.O INV. 93 [®] Street. T-Vol Inno extension from the Tom INV. 30 [®] Avenue to Springfills Boulevard Country / \$ 1,075,00.600 9 R.Q INV. 93 [®] Street. T-Vol Inno extension from the Tom Inv. 50 [®] Avenue to Springfills Boulevard Country / \$ 2,986,300 9 R.Q INV. 93 [®] Street. T-Vol Inno extension from the Tom Inv. 50 [®] Avenue to Springfills Boulevard Country / \$ 1,598,300 1 R.B INV. 20 [®] Street. Tow Inv. 20 Extension from the Tom Inv. 50 Springfills Boulevard Country / \$ 1,598,300 1 R.B INV. 20 [®] Street. Tow Inv. 20 Extension from Springfills Boulevard Countr					<u> </u>		-		
R-L NN 8 g Street - Two-lane extended nrow New Flace to NN 9 g Avenue County		* ************************************					٠		
RM NV 83 Street - Two-lane extension from from NY 15 Place to NV 33 Avenue County					· ·		٠		
RN NV 98 Street - Vivilent to a lanser from WX 28 Avenue to SW 39 Avenue SW 30 Aven					· ·		٠,		
RO NV 83 Street - Two lane extension from Em NY 30 Avenue to Springfulls Boulevard County	-				· ·		-		
R-P W 9 Street - Two-lane extension from truminus to Springfillis Boulevard			15-45 Mic 200 (2-45)		· ·		÷		6
R. Wy.98 Street Two-lane extension from NW 92 Avenue to Springfulls Boulevard County					· ·		÷		
R-R No. 2016 Street - Two-lane extension from Newberry Road to NW 3g [®] Avenue Cliy					·		÷		8
RS Radio Road = Two-lane extension from SW 34th Street to Hull Road University					✓		4		
R-T S.E. Se Street — New two-lane roadway from SE Depot Avenue to SE April Se Se Street Two-lane extension from SE Bept Avenue to SE April Se Se Se Se Se Se Se S					✓		-		30
R-U SE IT Street - Two-lane extension from SE Bhawthorne Road	-				✓		'		
EAC Springfhills Boulevard - New two-lane roadway from NW 39th Avenue to NW 83th Street County	-				✓		'		
R-V Springht S Connector - New two-lane roadway from Springht S Boulevard to Millhopper Road County	-				✓		\$		
R.Y. SW 20 th SW 20 th Avenue - Widen to 4 lanes from SW 65 th Street to SW 20 th Avenue - Widen to 4 lanes from SW 65 th Street to SW 30 th Street to SW 20 th Avenue - Two-lane extension from Archer Road to Hull Road University	-	The state of the s			✓		\$		
R-Y SW 20 th Avenue - Widen to 4 lanes from SW 62 rd Boulevard to SW 43 rd Street County	-			✓	✓		\$	The state of the s	
R.Z. SW 23 rd Terrace Extension — Two-lane extension from Archer Road to Hull Road University					✓		\$		
R-AA SW 24 th Avenue – Two-lane extension from SW 49 th Boulevard to SW 43 rd Street City ✓ \$ 3,668,800 28 R-BB SW 47 th Avenue – Two-lane extension from SW 34 th Street to Williston Road City ✓ \$ 3,242,200 31 R-CC SW 62 rd Boulevard – Four-lane extension from SW 20 th Avenue City ✓ \$ 27,000,000 27 R-DD SW 62 rd Boulevard – Widen to 4 lanes from SW 20 th Avenue to Newberry Road City ✓ \$ 18,400,000 36 R-EE SW 63 rd Boulevard – Two-lane extension from Archer Road to SW 24 th Avenue County ✓ \$ 18,000,000 15 R-EF Williston Road – Widen to 4 lanes from SW 62 rd Avenue to 175 State ✓ \$ 6,699,900 15 R-FF Williston Road – Widen to 4 lanes from SW 62 rd Avenue to 175 State ✓ ✓ \$ 6,699,900 15 R-FG Resurfacing Program - Miscellaneous Roadway Maintenance Projects City / ✓ ✓ \$ 3,000,000 new Transit Projects City / ✓ ✓ \$ 14,80,000 65 T-B Celebration Pointe Park a Ride Facility <t< td=""><td></td><td></td><td></td><td></td><td></td><td></td><td>Ś</td><td></td><td></td></t<>							Ś		
R-BB SW 47 th Avenue — Two-lane extension from SW 34 th Street to Williston Road City	-				✓		\$		
R-CC SW 62 nd Boulevard - Four-lane extension from Butler Plaza to SW 20 th Avenue City ✓ \$ 27,000,000 27 R-DD SW 65 nd Boulevard - Widen to 4 lanes from SW 20 th Avenue to Newberry Road City ✓ \$ 18,400,000 36 R-EE SW 63 nd Boulevard - Two-lane extension from Archer Road to SW 24 th Avenue County ✓ \$ 14,590,100 15 R-FF Williston Road - Widen to 4 lanes from SW 20 th Avenue to 175 State ✓ ✓ \$ 6,090,900 17 R-GG Resurfacing Program - Miscellaneous Roadway Maintenance Projects City / County ✓ \$ 30,000,000 new Transit Projects					/		Ś		
R-DD SW 62 nd Boulevard – Widen to 4 lanes from SW 20 th Avenue to Newberry Road City ✓ \$ 18,400,000 36 R-EE SW 63 nd Boulevard – Two-lane extension from Archer Road to SW 24 th Avenue County ✓ \$ 14,590,100 15 R-FF Williston Road – Widen to 4 lanes from SW 62 nd Avenue to 1-75 State ✓ ✓ \$ 30,000,000 new R-GG Resurfacing Program - Miscellaneous Roadway Maintenance Projects City / County ✓ \$ 30,000,000 new T-A Archer Park & Ride Facility ✓ ✓ \$ 4,480,000 65 T-B Celebration Pointe Park and Ride City ✓ ✓ \$ 4,480,000 65 T-C Eastside Activity Center Park and Ride (SE 43 rd St and Hawthorne Road) City ✓ ✓ \$ 4,480,000 63 T-D Expand weekend service on City routes (minimum 60 min. frequency & 10 hrs service) City ✓ ✓ \$ 7,500,000 43 T-E Extend regular transit service through Springfills City ✓ ✓ \$ 1,400,000 86 T-G <t< td=""><td></td><td></td><td></td><td></td><td>✓</td><td></td><td>\$</td><td></td><td></td></t<>					✓		\$		
R-EE SW 63 rd Boulevard − Two-lane extension from Archer Road to SW 24 th Avenue County ✓ \$ 14,590,100 15 R-FF Williston Road − Widen to 4 lanes from SW 65 rd Avenue to 1-75 R-GF Resurfacing Program - Miscellaneous Roadway Maintenance Projects City / ✓ \$ 30,000,000 new Transit Projects T-A Archer Park & Ride Facility ✓ ✓ ✓ \$ 4,480,000 65 T-B Celebration Pointe Park and Ride City ✓ ✓ ✓ \$ 4,480,000 65 T-C Eastside Activity Center Park and Ride (SE 43 rd St and Hawthorne Road) City ✓ ✓ ✓ \$ 4,480,000 63 T-C Expand weekend service on City routes (minimum 60 min. frequency & 10 hrs service) City ✓ ✓ \$ 1,400,000 85 T-F Extend regular transit service through Celebration Pointe City ✓ ✓ \$ 1,400,000 85 T-F Extend regular service in southwest Gainesville (SW 40 th Boulevard and SW 47 th Avenue area) City ✓ ✓ \$ 1,400,000 50 T-G Extend regular service in southwest Gainesville (SW 40 th Boulevard and SW 47 th Avenue area) City ✓ ✓ \$ 1,400,000 50 T-G Extend regular service in southwest Gainesville (SW 40 th Boulevard and SW 47 th Avenue area) City ✓ ✓ \$ 1,400,000 50 T-H Extend regular service in southwest Gainesville (SW 40 th Boulevard and SW 47 th Avenue area) City ✓ ✓ \$ 1,400,000 50 T-H Extend regular service in southwest Gainesville (SW 40 th Boulevard and SW 47 th Avenue area) City ✓ ✓ \$ 4,480,000 50 T-H Extend regular service in southwest Gainesville (SW 40 th Boulevard and SW 47 th Avenue area) City ✓ ✓ \$ 4,480,000 50 T-H Extend regular service in southwest Gainesville (SW 40 th Boulevard and SW 47 th Avenue area) City ✓ ✓ \$ 4,480,000 50 T-H Extend regular service in southwest Gainesville (SW 40 th Boulevard and SW 47 th Avenue area) City ✓ ✓ \$ 4,480,000 50 T-H Extend regular service in southwest Gainesville (SW 40 th Boulevard and SW 47 th Avenue area) City ✓ ✓ \$ 4,480,000 50 T-H Extend regular service in southwest Gainesville (SW 40 th Boulevard and SW 47 th Avenue area) City ✓ ✓ \$ 4,480,000 50 T-H Extend regular service in southwest Gainesville (SW 40 th Boulevard and SW 47 th Avenue are					1		Ś	1925	
R-FF Williston Road - Widen to 4 lanes from SW 62 nd Avenue to 1-75 State			33330		✓		Ś		
R-GG Resurfacing Program - Miscellaneous Roadway Maintenance Projects City County S 30,000,000 new				✓	✓		\$	29 (13) 20 (20)	
Transit Projects \$ 112,020,000 T-A Archer Park & Ride Facility ✓ ✓ \$ 4,480,000 65 T-B Celebration Pointe Park and Ride City ✓ ✓ \$ 4,480,000 60 T-C Eastside Activity Center Park and Ride (SE 43 rd St and Hawthorne Road) City ✓ ✓ \$ 4,480,000 63 T-D Expand weekend service on City routes (minimum 60 min. frequency & 10 hrs service) City ✓ ✓ \$ 7,500,000 43 T-E Extend regular transit service through Celebration Pointe City ✓ \$ 1,400,000 86 T-F Extend regular transit service through Springhills City ✓ \$ 1,400,000 86 T-G Extend regular service in southwest Gainesville (SW 40 th Boulevard and SW 47 th Avenue area) City ✓ \$ 1,400,000 50 T-H Extend regular service in south Gainesville (Sw 40 th Boulevard and SW 47 th Avenue area) City ✓ \$ 1,400,000 50 T-H Extend regular service in south Gainesville (Sw 40 th Boulevard and SW 47 th Avenue area) City ✓ \$ 1,400,000	-				✓		\$		
T-A Archer Park & Ride Facility T-B Celebration Pointe Park and Ride City T-C Eastside Activity Center Park and Ride (SE 43 rd St and Hawthorne Road) T-C Expand weekend service on City routes (minimum 60 min. frequency & 10 hrs service) City T-E Extend regular transit service through Celebration Pointe T-F Extend regular transit service through Springhills City T-F Extend regular service in southwest Gainesville (SW 40 th Boulevard and SW 47 th Avenue area) T-H Extend regular service in south Gainesville (South Main Street and Williston Road area) T-F Extend regular service in southwest Gainesville (South Main Street and Williston Road area) City T-F Extend regular service in southwest Gainesville (South Main Street and Williston Road area) City T-F Extend regular service in south Gainesville (South Main Street and Williston Road area) City T-F Extend regular service in south Gainesville (South Main Street and Williston Road area) City T-F Extend regular service in South Gainesville (South Main Street and Williston Road area) City T-F Extend regular service in South Gainesville (South Main Street and Williston Road area) City T-F Extend regular service in South Gainesville (South Main Street and Williston Road area) City T-F Extend regular service in South Gainesville (South Main Street and Williston Road area) City T-F Extend regular service in South Gainesville (South Main Street and Williston Road area) City T-F Extend regular service in South Gainesville (South Main Street and Williston Road area) City T-F Extend regular service in South Gainesville (South Main Street and Williston Road area) City T-F Extend regular service in South Gainesville (South Main Street and Williston Road area) City T-F Extend regular service in South Gainesville (South Main Street and Williston Road area) City T-F Extend regular service in South Gainesville (South Main Street and Williston Road area) City T-F Extend regular service in South Gainesville (South Main Street and Williston Roa							\$		
T-B Celebration Pointe Park and Ride City City City S 4,160,000 60 T-C Eastside Activity Center Park and Ride (SE 43 rd St and Hawthorne Road) City City S 4,480,000 63 T-D Expand weekend service on City routes (minimum 60 min. frequency & 10 hrs service) City City City S 7,500,000 43 T-E Extend regular transit service through Celebration Pointe City City S 1,400,000 85 T-F Extend regular transit service in southwest Gainesville (SW 40 th Boulevard and SW 47 th Avenue area) City City City S 1,400,000 50 T-H Extend regular service in south Gainesville (SW 40 th Boulevard and SW 47 th Avenue area) City City S 1,400,000 50 T-H Extend regular service in south Gainesville (South Main Street and Williston Road area) City S 1,400,000 50 T-H Extend regular service in south Gainesville (South Main Street and Williston Road area) City S 4,480,000 87 T-J Hawthorne Park & Ride Facility City S 4,480,000 59 T-K Increase weekday frequencies on City routes (minimum 30 min. frequency) City S 15,000,000 41	T-A		City	✓	✓		\$		65
T-C Eastside Activity Center Park and Ride (SE 43 rd St and Hawthorne Road) T-D Expand weekend service on City routes (minimum 60 min. frequency & 10 hrs service) City T-E Extend regular transit service through Celebration Pointe City T-F Extend regular transit service through Springhills City T-G Extend regular service in southwest Gainesville (SW 40 th Boulevard and SW 47 th Avenue area) City T-H Extend regular service in south Gainesville (South Main Street and Williston Road area) City T-I Five Points Transfer Station City T-J Hawthorne Park & Ride Facility City T-K Increase weekday frequencies on City routes (minimum 30 min. frequency) City T-J Spoo,000 43 City T-J Hawthorne Park & Ride Facility City T-J Spoo,000 43 City T-J Spoo,000 50 City T-J Spoo,000 60 City City T-J Spoo,000 60 City	T-B				✓		\$		
T-D Expand weekend service on City routes (minimum 60 min. frequency & 10 hrs service) T-E Extend regular transit service through Celebration Pointe City City City Fixed regular transit service through Springhills City Ci	T-C	Eastside Activity Center Park and Ride (SE 43 rd St and Hawthorne Road)		✓	✓		\$		
T-E Extend regular transit service through Celebration Pointe T-F Extend regular transit service through Springhills City City City T-G Extend regular service in southwest Gainesville (SW 40 th Boulevard and SW 47 th Avenue area) City T-H Extend regular service in south Gainesville (South Main Street and Williston Road area) City City T-I Five Points Transfer Station T-J Hawthorne Park & Ride Facility T-J Hawthorne Park & Ride Facility City City T-K Increase weekday frequencies on City routes (minimum 30 min. frequency) City Ci	T-D				✓		\$		
T-F Extend regular transit service through Springhills T-G Extend regular service in southwest Gainesville (SW 40 th Boulevard and SW 47 th Avenue area) City T-H Extend regular service in south Gainesville (South Main Street and Williston Road area) City T-I Five Points Transfer Station T-J Hawthorne Park & Ride Facility T-K Increase weekday frequencies on City routes (minimum 30 min. frequency) City T-K Increase weekday frequencies on City routes (minimum 30 min. frequency) City T-K Increase weekday frequencies on City routes (minimum 30 min. frequency) City T-K Increase weekday frequencies on City routes (minimum 30 min. frequency) City T-K Increase weekday frequencies on City routes (minimum 30 min. frequency) City T-K Increase weekday frequencies on City routes (minimum 30 min. frequency) City T-K Increase weekday frequencies on City routes (minimum 30 min. frequency)	T-E				✓		\$		
T-G Extend regular service in southwest Gainesville (SW 40 th Boulevard and SW 47 th Avenue area) T-H Extend regular service in south Gainesville (South Main Street and Williston Road area) T-I Five Points Transfer Station T-J Hawthorne Park & Ride Facility T-K Increase weekday frequencies on City routes (minimum 30 min. frequency) City Standard 4,480,000 59 City T-K Increase weekday frequencies on City routes (minimum 30 min. frequency) City C	T-F				✓		\$	- Direction	
T-H Extend regular service in south Gainesville (South Main Street and Williston Road area) T-I Five Points Transfer Station City ✓ \$ 1,400,000 51 City ✓ \$ 4,480,000 87 T-J Hawthorne Park & Ride Facility City ✓ \$ 4,480,000 59 T-K Increase weekday frequencies on City routes (minimum 30 min. frequency) City ✓ \$ 15,000,000 41	T-G				✓.		\$	-01-01-	-100
T-I Five Points Transfer Station City ✓ ✓ \$ 4,480,000 87 T-J Hawthorne Park & Ride Facility City ✓ \$ 4,480,000 59 T-K Increase weekday frequencies on City routes (minimum 30 min. frequency) City ✓ \$ 15,000,000 41	T-H				✓		\$		
T-J Hawthorne Park & Ride Facility	T-I			✓	✓		\$		
T-K Increase weekday frequencies on City routes (minimum 30 min. frequency)	-			✓	✓		\$		
					✓		\$		
	T-L				✓		\$		

			State Highway	Surface Transportation	Transportation Alternatives		Estimated Total	Old
0	Year 2040 Long Range Transportation Plan Update - Adopted Needs Plan Projects	Ownership	System	Program	Program		Cost	ID
T-M	Intercity Weekday Commuter Service to/from Archer	City		✓		\$	1,000,000	54
T-N	Intercity Weekday Commuter Service to/from Hawthorne	City		✓		\$	1,000,000	55
T-O	Intercity Weekday Commuter Service to/from High Springs & Alachua	City		✓		\$	1,000,000	52
T-P	Intercity Weekday Commuter Service to/from Newberry	City		✓		\$	1,000,000	53
T-Q	Intercity Weekday Commuter Service to/from Waldo	City		✓		\$	1,000,000	56
T-R	Newberry Village Park and Ride (Newberry Road just east of Ft. Clarke Blvd)	City	✓	✓		\$	4,480,000	62
T-S	Oaks Mall Transit Center / Park & Ride Facility	City		√		\$	6,240,000	45
T-T	Santa Fe College Transit Center	City		✓		\$	6,240,000	58
T-U	Springhills Area Park and Ride (North of 39 th Ave)	City		✓		\$	4,160,000	61
T-V	Transit Program - Miscellaneous transit facilities and amenities, including bus purchases	City		✓		\$	25,000,000	75
T-W	University of Florida Transit Center	City		✓		\$	6,240,000	57
T-X	Waldo Park & Ride Facility	City	✓	✓		\$	4,480,000	64
	Bicycle & Pedestrian Projects					\$	44,541,900	
BP-A	Archer Braid – Construct overpass of Hull Road / 34 th Street intersection	(see footnote #2)	✓	✓	✓	\$	5,950,000	69
BP-B	Bicycle Program - Miscellaneous bicycle lanes and facilities	(see footnote #1)		✓	✓	\$	10,000,000	74
BP-C	Bivens Braid – Construct shared use path on SW 23 rd Street from SW 23 rd Terrace to Archer Road	City		✓	✓	\$	300,700	80
BP-D	Glen Springs Braid – Construct shared use path on Glen Springs Road corridor from NW 34 th Street to NW 16 th Terrace	City		✓	✓	\$	1,102,500	79
BP-E	Glen Springs Braid - NW 19th Lane – Construct bicycle facaility from NW 16 th Terrace to NW 13 th Street	City		✓	✓	\$	350,000	81
BP-F	Hawthorne Braid – Extend CSX trail from NW 16 th Avenue to NW 39 th Avenue	City		✓	✓	\$	905,900	66
BP-G	Millhopper Braid – Construct bike lanes on NW 16 th Avenue from NW 13 th Street to N Main Street	City		✓	✓	\$	349,500	82
ВР-Н	Multimodal Emphasis Corridor (Safety Study) on NE/SE Waldo Road from SE 16th Avenue to NE 39th Avenue	State	✓	✓	✓	\$	600,000	new
BP-I	Multimodal Emphasis Corridor on NW/SW 13 th Street from NW 33 rd Avenue to Archer Road	State	✓	✓	✓	\$	6,000,000	77
BP-J	Multimodal Emphasis Corridor on University Avenue from Gale Lemerand Drive to Waldo Road	State	1	✓	✓	\$	6,000,000	78
BP-K	Pedestrian Program - Miscelllaneous sidewalk and pedestrian projects, including auditory signals at crossings	(see footnote #1)		✓	✓	\$	8,000,000	73 & 76
BP-L	SW 40 th Blvd – Construct trail from SW 34 th Street to Archer Braid at SW 30 th Avenue	City		1	✓	\$	822,400	70
BP-M	University Braid – New trail on University Avenue from Waldo Road to NE 55 th Blvd.	State	✓	✓	✓	\$	1,426,400	67
BP-N	Williston Road - Construct bicycle/pedestrian trail from I-75 to Waldo Road	State	✓	✓	✓	\$	2,734,500	84
	Aspirational Projects (beyond 2040)							
A-A	Archer Road - Provide dedicated transit lanes from Celebration Pointe to SW 91st Street	County						90
A-B	Celebration Pointe Boulevard - Provide dedicated transit lanes from SW 62nd Boulevard to SW Archer Road	County						89
A-C	Fort Clarke Boulevard - Provide dedicated transit lanes from NW 23rd Avenue to NW 15th Place	County						95
A-D	Hawthorne Road - Provide dedicated transit lanes from SE 27th Street to SE 43rd Street	County						100
A-E	Newberry Road - Provide dedicated transit lanes from I-75 to NW 143rd Street	County						94
A-F	NW 15th Place - Provide dedicated transit lanes from Fort Clarke Boulevard to NW 76th Boulevard	County						96
A-G	NW 76th Boulevard - Provide dedicated transit lanes from NW 15th Place to Newberry Road	County						97
A-H	NW 83rd Street - Provide dedicated transit lanes from NW 23rd Avenue to NW 39th Avenue	County						88
A-I	NW 122nd Street - Provide dedicated transit lanes from Newberry Road to Springhills Boulevard	County						98
A-J	Springhills Boulevard - Provide dedicated transit lanes from NW 122 nd Street to NW 83 rd Street	County						99
A-K	SW 91st Street - Provide dedicated transit lanes from SW Archer Road to SW 46th Boulevard	County						91
A-L	SW 122nd Street - Provide dedicated transit lanes from SW 46th Boulevard to SW 24th Avenue (partial new corridor)	County						92
A-M	SW 122nd Street - Provide dedicated transit lanes from SW 24th Avenue to Newberry Road	County						93
S	#1- Ownership will be determinted later when specific project is identified.				Total Cos	t \$	500,124,700	

^{#1-} Ownership will be determinted later when specific project is identified.

Total Cost \$ 500,124,700

^{#2-} Ownership has not been determined at this ttime.

Table 1

Gainesville Metropolitan Area Capacity Program Estimates

State and Federal Funds from the Year 2040 Forecast (Millions of Current Year Dollars)

		20-Year Total		
Capacity Programs	2021-25	2026-30	2031-40	2021-2040
State Highway System- Construction and Right-of-Way (State Funds)	18.0	14.5	24.8	57.3
Surface Transportation Program (Bicycle/Pedestrian/Highway/Transit) (Federal Funds)	6.6	5.4	9.1	21.1
Transportation Alternatives Program (Bicycle/Pedestrian) (Federal Funds)	1.1	0.94	2.9	4.94
Total Capacity Programs	25.7	20.84	36.8	83.34

Footnote-

Forecasted transit revenues totaling \$52.7 million (current year dollars) through the Year 2040 will be needed to fund existing transit service and capital deficiencies and will not be available to fund future transit expansion projects. Therefore, transit forecast revenues are not included in this table.

 $t: \label{limit} $$t: \marlie\ms 16 \label{limit} $$t: \marlie\ms 16 \label{limit} $$\marlie\ms 16 \label{limit} $$$\marlie\ms 16 \label{limit} $$\marlie\ms 16 \labelle\ms 16 \labelle\ms$

	Partial funding or funding commitment	Project increases accessability to economic hubs	Project reduces vehicle trips on major corridors	Congestion reduction on the Regional System	Project shifts mode from auto to other	Project does not adversley effect the environment	Project expands network connectivity
Support economic vitality							
Support Transportation projects that promote economic development							
Consider capacity enhancement projects that allow for the epansion of existing commercial centers	•	•	0	0	0	0	•
Support projects that improve connectivity to existing or planned economic centers							
Increase Safety and Security for motorized and non-motorized users							
Support projects that increase safety for all users, such as improved access management to reduce crashes, variable message signs							
to warn motorists of unsafe conditions, provision of sidewalks, transit bicycle facilities and late night transit services to deter drunk Implement techniques and road design to reduce fatalities and serious injuries from common intersection crashes and lane							
departures. Support projects that increase security for all users of transit, such as adequate lighting at bus stops, equipment on buses and transit	•	•	•	•	•	0	•
facilities to monitor/prevent harmful activity and adequate bicycle parking facilities. Encourage development of alternative fuel sources and multimodal infrastructure to provide continuing transportation services in							
the event of scarcity. Coordinate with appropriate agencies to accommodate incident management and emergency management.							
Increase the accessibility and mobility of people and freight							
Improve the level of service for roads using transportation system management strategies (such as computerized traffic signal							
systems, motorist information systems and incident management systems) and transportation demand management strategies Encourage the construction of bus bays (turnouts) where possible.	•	•	•	•	•	0	
Preserve the intended function of roads on the Florida Strategic Intermodal System for intercity travel and freight movement.	•	•	9	•	•		•
Expand transit service to improve accessibility, availability and competitiveness of transit as a viable travel option.							
Protect and enhance the environment, promote energy conservation, improve the quality of life and promote consistency between							
transportation improvements and State and local planned growth and economic development patterns Support land use designations and encourage development plans that reduce vehicle miles traveled and are transit-supportive.							
Develop and expand a network that provides multi-modal transportation opportunities for bicyclists and pedestrians.	0	•	0	•	•	•	
Reduce adverse impacts of transportation on the environment, including habitat and ecosystem fragmentation, wildlife collisions		•	•	•	·	•	•
and non-point source pollution. Coordinate transportation and future land use decisions to promote efficient development patterns and a choice of transportation							
modes, consistent with local comprehensive plans.							
Enhance the integration and connectivity of the transportation system, across and between modes, for people and freight							
Construct park-and-ride lots, transit intermodal centers and freight intermodal centers at appropriate locations.	•	•	0	•	•	0	•
Provide adequate sidewalks to all bus stops and bicycle racks on all buses.		•	· ·	•		•	•
Promote efficient system management and operation							
Develop a transportation system that disperses traffic throughout the local transportation grid rather than concentrating traffic on a							
few major roads. Encourage the development and location of employment and service centers that reduce travel distances from residential areas and	•	•	•	•	0	0	•
to transit services. Continue to implement a coordinated traffic signal system plan to improve road efficiency and to maintain traffic flow.							
Emphasize the preservation of the existing transportation system							
Direct sufficient resources to preserve existing transportation infrastructure.	•	0	•	0	•	•	0
Protect existing and future road rights-of-way from building encroachment.							
Averaged Score (Weight)	4,1	3.9	3.0	3.6	3.3	3.0	4.1

Project

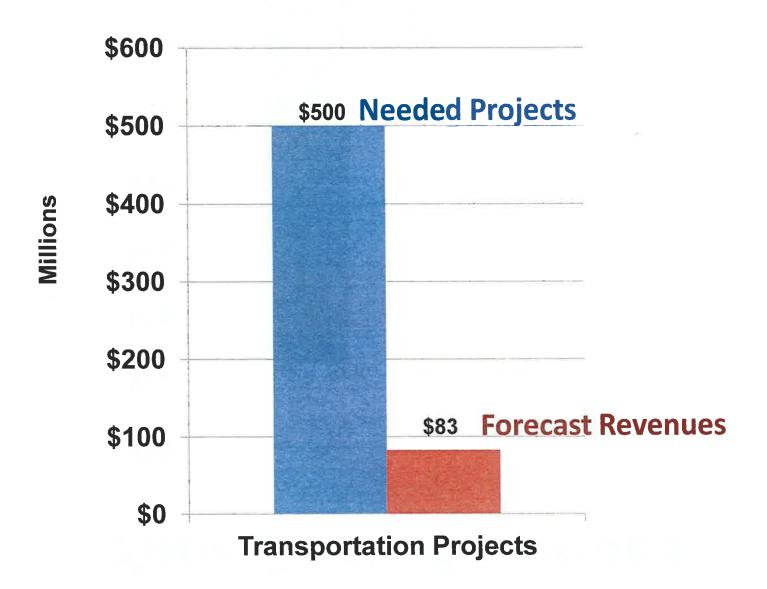
			Partial funding or funding	Project increases accessability to	reduces vehicle trips on major	Congestion reduction on the Regional	Project shifts mode from	Project does not adversley effect the	Project expands network	
		2040 Long Range Transportation Plan Update - Proposed Needs Plan Projects	commitment	economic hubs	corridors	System	auto to other	environment	connectivity	Total
		Average Svore (Weight)	4.1	3.9	3.0	3.6	3.3	3.0	4.1	25.0
8	1	Roadway Projects	Charle		El cl l	ED equation	ED et al.		The state of the s	
R-R	1	NW 122 nd Street – Two-lane extension from Newberry Road to NW 39 th Avenue	Check	Check	Check	Check	Check	Check	☑ Check	17.9
R-F	2	NW 23 rd Avenue – Two-lane extension from NW 98 th Street to NW 122nd Street	Check	☐ Check ☐ Check	☐ Check	☑ Check ☑ Check	☐ Check	☐ Check	☑ Check ☑ Check	7.7
R-G	3	NW 23 rd Avenue – Two-lane extension from NW 122nd Street to NW 143 rd Street	Check					~	201	7.7
R-K	4	NW 76 th Boulevard – Two-lane extension from terminus to NW 83 rd Street Extension	☑ Check	☑ Check ☑ Check	☑ Check ☑ Check	☐ Check ☑ Check	☐ Check ☑ Check	☑ Check ☑ Check	☑ Check ☑ Check	18.1
R-L	5	NW 83 rd Street – Two-lane extension from Newberry Road to NW 15 th Place	Check	☑ Check	☑ Check					20.9
R-M	6	NW 83 rd Street – Two-lane extension from NW 15 th Place to NW 23 rd Avenue	Check	☑ Check	□Check	L⊈ Check ☐ Check	☑Check ☑Check	☑ Check ☑ Check	∐Check	16.7
R-O	7	NW 83 rd Street – Two-lane extension from NW 39 th Avenue to Springhills Boulevard	☑ Check	☑ Check	☐ Check	☐ Check	☑ Check	☑ Check	☑Check ☑Check	18.4
R-V	8	Springhills Boulevard – New two-lane roadway from NW 122 nd Street to NW 83 rd Street	☑ Check	☑ Check	Check					18.4
R-Q	9	NW 98 th Street – Two-lane extension from NW 39 th Avenue to Springhills Boulevard	☑ Check	☑ Check	☐ Check	Check	☐ Check	□Check	Check	12.1
R-P	10	NW 91 st Street – Two-lane extension from terminus to Springhills Boulevard	☑ Check			☐ Check	∐ Check	∐ Check	☑ Check	12.1
R-W	11	Springhills Connector – New two-lane roadway from Springhills Boulevard to Millhopper Road	☑ Check	☑ Check	☐ Check	☐ Check	☑ Check	☐ Check	☑ Check	15.4
R-E	12	NW 23 rd Avenue – Widen to four lanes from NW 98 th Street to NW 83 rd Street	Check	Check	Check	☑ Check	∐ Check	☑ Check	∐Check	13.4
R-D	13	NW 23 rd Avenue – Widen to four lanes from NW 83 rd Street to NW 58 th Boulevard	Check	☑Check	☑ Check	☑ Check	∐ Check	☑ Check	☐ Check	13.4
R-A	14	Archer Road – Widen to four lanes from Tower Road to SW 122 nd Street (MTPO boundary)	☑ Check	☑ Check	Check	☑ Check	☐ Check	☑ Check	∐Check	14.6
R-X	15	SW 20 th /SW 24 th Avenue – Widen to four lanes from SW 61 st Street to SW 62 nd Boulevard	☑ Check	☑ Check	☑ Check	☑ Check	☑ Check	☑ Check	∐ Check	20.9
R-EE	16	SW 63 rd Boulevard – Two-lane extension from Archer Road to SW 24 th Avenue	Check	∐ Check	☑ Check	Check	☑ Check	∐ Check	☑ Check	14.0
R-FF	17	Williston Road – Widen to four lanes from SW 62 nd Avenue to I-75	Check	☑ Check	☑ Check	☑ Check	Check	☑ Check	Check	13.4
R-Z	18	SW 23 rd Terrace Extension – Two-lane extension from Archer Road to Hull Road	☑ Check	Check	☑ Check	Check	Check	☑ Check	☑ Check	21.7
R-N	19	NW 83 rd Street – Widen to four lanes from NW 23 rd Avenue to NW 39 th Avenue	Check	☑ Check	☑ Check	☑ Check	☑ Check	☑ Check	Check	16.7
R-CC	20	SW 62 nd Boulevard – Four-lane extension from Butler Plaza to SW 20 th Avenue	☑ Check	☑ Check		☑ Check	✓ Check	Check	☑ Check	22.0
R-AA	21	SW 24 th Avenue – Two-lane extension SW 40 th Boulevard to SW 43 rd Street	☑ Check	☑ Check	∐ Check	∐ Check	☑ Check	☑ Check	☑ Check	18.4
R-B	22	Hull Road – Two-lane extension from SW 38 th Terrace to SW 43 rd Street	Check	☑ Check	∐ Check	☑ Check	Le Check	L'I Check	L⊈ Check	17.9
R-S	23	Radio Road – Two-lane extension from SW 34 th Street to Hull Road	☑ Check	☑ Check	L. Check	L. Check	☑ Check	☑ Check	L Check	18.4
R-BB	24	SW 47 th Avenue – Two-lane extension from SW 34 th Street to Williston Road	Check	∐Check	☑ Check	☑ Check	Check	☑ Check	☑ Check	17.0
R-T	25	SE 6 th Street – New two-lane roadway from SE Depot Avenue to SE 4 th /5 th Avenue	Check	✓ Check	L. Check	∐ Check	LI Check	☑ Check	L Check	11.0
R-U	26	SE 21 st Street – Two-lane extension from SE 8 th Avenue to SE Hawthorne Road	Check	☑ Check	☑ Check	☐ Check	LICheck	☑ Check	☑ Check	14.0
R-Y	27	SW 20 th Avenue – Widen to four lanes from SW 62 nd Boulevard to SW 43 rd Street	Check	☑ Check	☑ Check	<u></u> Check	⊡ Check	∐Check	∐ Check	13.7
R-DD	28	SW 62 nd Boulevard – Widen to four lanes from SW 20 th Avenue to Newberry Road	☑ Check	☑ Check	☑ Check	☑ Check	☑ Check	☑ Check	Check	20.9
R-H	29	NW 34 th Street – Widen to four lanes from University Avenue to NW 16 th Avenue	Check	∠ Check	L⊈] Check	⊡ Check	☑Check	☑Check	∐ Check	16.7
R-I	30	NW 34 th Street – Widen to four lanes from NW 16 th Avenue to NW 39 th Avenue	Check	☑ Check	☑ Check	∠ Check	☑ Check	∐Check	☐ Check	13.7
R-J	31	NW 34 th Street – Widen to four lanes from NW 39 th Avenue to US 441	Check	☑ Check	☑ Check	 ∐ Check	☑ Check	∐Check	LJ Check	13.7
R-C	32	Intelligent Transportation Systems Program - Miscellaneous Intelligent Transportation Systems Projects	Check	∐Check	☑ Check	☑ Check	∐Check	☑ Check	∐Check	9.6
R-GG	33	Resurfacing Program - Misceallaneous Roadway Maintenance Projects	☑ Check	☑ Check	Check	Check	Check	☑ Check	Check	11.0
		Transit Projects								-
T-K	34	Increase weekday frequencies on City routes (minimum 30 min. frequency)	Check	☑ Check	☑ Check	☑ Check	L⊈ Check	☑ Check	□Check	16.7
T-L	35	Increase weekday operating hours on City routes (minimum 14 hours service)	Check	☑ Check	☑ Check	☑ Check	L⊈Check	☑ Check	☐ Check	16.7
T-D	36	Expand weekend service on City routes (minimum 60 min. frequency & 10 hrs service)	Check	☑ Check	☐ Check	☑ Check	☑ Check	☑ Check	☐ Check	13.7
T-S	37	Oaks Mall Transit Center / Park & Ride Facility	Check	☑ Check	☑ Check	☑ Check	☑ Check	☑ Check	☑ Check	20.9
T-G	38	Extend regular service in southwest Gainesville (SW 40 th Boulevard and SW 47 th Avenue area)	Check	Check	Check	☑ Check	Check	Check	☑ Check	14.0
T-H	39	Extend regular service in south Gainesville (South Main Street and Williston Road area)	Check	☐ Check	☐ Check	∠ Check	☑ Check	☑ Check	☑ Check	14.0
T-O	40	Intercity Weekday Commuter Service to/from High Springs & Alachua	Check	☑ Check	∐ Check	∐Check	☑ Check	☑ Check	☑ Check	14.3
T-P	41	Intercity Weekday Commuter Service to/from Newberry	∐Check	☑ Check	Check	Check	☑ Check	☑ Check	☑ Check	14.3
T-M	42	Intercity Weekday Commuter Service to/from Archer	Check	☑ Check	LI Check	∐Check	L⊈ Check	∠ Check	☑ Check	14.3
T-N	43	Intercity Weekday Commuter Service to/from Hawthorne	Check	☑ Check	LJCheck	LI Check	☑ Check	∠ Check	☑ Check	
T-Q	44	Intercity Weekday Commuter Service to/from Waldo	Check	L⊈ Check	☐ Check	∐ Check	☑ Check	☑ Check	☑ Check	14.3
T-W	45	University of Florida Transit Center	☑ Check	∠ Check	⊡ Check	☑ Check	☑ Check	L⊈ICheck	☑ Check	25.0
	.,	Janes, Contraction		☑ Check	⊡ Check	☑ Check	☑ Check	⊡ Check	☑ Check	23.0

reduces Project Congestion Project does Project Partial funding increases vehicle trips on reduction on Project shifts not adversley expands or funding accessability to major the Regional mode from effect the network **☑**6ħ٩ħ/itment economic hubs 2040 Long Range Transportation Plan Update - Proposed Needs Plan Projects corridors System auto to other environment connectivity Total ✓ Check ✓ Check ✓ Check T-T 46 Santa Fe College Transit Center Check 20.9 ☐.Check LICheck Check ✓ Check ✓ Check T-J 47 Hawthorne Park & Ride Facility Check 14.3 ✓ Check ✓ Check Check ✓ Check Check Check T-B 48 Celebration Pointe Park and Ride ☑ Check 25.0 Check **U** Check Check Check ✓ Check ☑ Check 49 Springhills Area Park and Ride (North of 39th Ave) ☑ Check T-U 25.0 ✓ Check ☑ Check ✓ Check 1/ Check ✓ Check V Check T-R 50 Newberry Village Park and Ride (Newberry Road just east of Ft. Clarke Blvd) Check 20.9 ✓ Check Check Check Check 51 Eastside Activity Center Park and Ride (SE 43rd St and Hawthorne Road) **✓** Check 1 Check T-C Check 14.3 ✓ Check Check LICheck ✓ Check ✓ Check | ✓ Check T-X 52 Waldo Park & Ride Facility Check 14.3 I/I Check Check Check Check ✓ Check ☑ Check T-A 53 Archer Park & Ride Facility Check 14.3 ✓ Check V Check ✓ Check ✓ Check **U** Check Check Extend regular transit service through Celebration Pointe Check 20.9 ✓ Check ☑ Check ✓ Check ✓ Check **✓** Check ✓ Check T-F 55 Extend regular transit service through Springhills Check 20.9 |v|Check ✓ Check **☑** Check ☑ Check ✓ Check Ly Check Check T-I 56 Five Points Transfer Station 20.9 Check ✓ Check ✓ Check ✓ Check ☑ Check Check T-V Transit Program - Miscellaneous transit facilities and amenities, including bus purchases ☑ Check 20.9 **Bicycle & Pedestrian Projects** ☐ Check ☑ Check ☐ Check ✓ Check ✓ Check ✓ Check 58 Hawthorne Braid – Extend CSX trail from NW 16th Avenue to NW 39th Avenue ☑ Check 17.6 ✓ Check ∐ Check Check ☑ Check ✓ Check ✓ Check BP-M 59 University Braid – New trail on University Avenue from Waldo Road to NE 55th Blvd. Check 14.3 Archer Braid – Construct overpass of Hull Road / 34th Street intersection ☑ Check ☑ Check ☑ Check ☑ Check √ Check ☑ Check ☑ Check 25.0 Check V Check Check ✓ Chec ∠ Check 1/1Check SW 40th Blvd – Construct trail from SW 34th Street to Archer Braid at SW 30th Avenue ☑ Check 21.4 62 Pedestrian Program - Miscelllaneous sidewalk and other pedestrian projects Check ☑ Check ☑ Check Check ☑ Check ☑ Check ☑ Check 17.3 ✓ Check ⊻ Check Check ☑ Check ✓ Check ✓ Check 63 Bicycle Program - Miscellaneous bicycle lanes and facilities Check 17.3 Multimodal Emphasis Corridor (Safety Study) on NE/SE Waldo Road from SE 16th Avenue to NE 39th Avenue Check ☑ Check ☑ Check ☑ Check ☑ Check ☑ Check √ Check 20.9 Multimodal Emphasis Corridor on NW/SW 13th Street from NW 33rd Avenue to Archer Road BP-I Check ☑ Check ☑ Check ☑ Check ☑ Check ☑ Check √ Check 20.9 BP-J 66 Multimodal Emphasis Corridor on SR 26 from Gale Lemerand to Waldo Road ☑ Check 25.0 ☐ Check LI Check Check ✓ Check ✓ Check ☑ Check Glen Springs Braid – Construct shared use path on Glen Springs Road corridor from NW 34th Street to NW 16th Terrace Check 10.4 ☑ Check ☑ Check L Check ✓ Check Check ✓ Check Bivens Braid – Construct shared use path on SW 23rd Street from SW 23rd Terrace to Archer Road BP-C ☑ Check 21.4 ☐ Check Check ☐Check ✓ Check **U** Check ☑ Check BP-E 69 Glen Springs Braid - NW 19th Lane – Construct two-way cycle track from NW 16th Terrace to NW 13th Street Check 14.6 ☐ Check ✓ Check LJCheck ✓ Check ✓ Check ✓ Check Millhopper Braid – Construct bike lanes on NW 16th Avenue from NW 13th Street to N Main Street Check 13.4 71 Williston Road - Construct bicycle/pedestrian trail from I-75 to Waldo Road Check Check ☑ Check Check ☑ Check ☑ Check ☑ Check 13.4 Aspirational Projects (beyond 2040) LICheck Check Check ☐ Check ☐ Check A-H NW 83rd Street - Provide dedicated transit lanes from NW 23rd Avenue to NW 39th Avenue Check Check 0 ☐ Check Check Check ☐ Check LiCheck A-B Celebration Pointe Boulevard - Provide dedicated transit lanes from SW 62nd Boulevard to SW Archer Road Check Check 0 ☐ Check Check Check ☐ Check ☐ Check Check A-A Archer Road - Provide dedicated transit lanes from Celebration Pointe to SW 91st Street ☐ Check 0 ☐ Check Check Check ☐ Check Check A-K SW 91st Street - Provide dedicated transit lanes from SW Archer Road to SW 46th Boulevard Check Check 0 Check Check ☐ Check ☐ Check Check A-L Check SW 122nd Street - Provide dedicated transit lanes from SW 46th Boulevard to SW 24th Avenue (partial new corridor) Check Check Check Check LICheck A-M Check ☐ Check SW 122nd Street - Provide dedicated transit lanes from SW 24th Avenue to Newberry Road 0 ☐ Check Check Check ☐ Check Check A-E Check Check Newberry Road - Provide dedicated transit lanes from I-75 to NW 143rd Street ☐ Check ☐ Check Check Check ☐ Check A-C Fort Clarke Boulevard - Provide dedicated transit lanes from NW 23rd Avenue to NW 15th Place Check Check Check Check Check ☐ Check A-F NW 15th Place - Provide dedicated transit lanes from Fort Clarke Boulevard to NW 76th Boulevard Check Check Check Check ☐ Check ☐ Check A-G NW 76th Boulevard - Provide dedicated transit lanes from NW 15th Place to Newberry Road Check Check 0 Check Check Check ☐ Check A-I Check Check NW 122nd Street - Provide dedicated transit lanes from Newberry Road to Springhills Boulevard ☐ Check Check ☐ Check ☐ Check Check Springhills Boulevard - Provide dedicated transit lanes from NW 122nd Street to NW 83rd Street A-J Check Check Check Check Check ☐ Check ☐ Check A-D Hawthorne Road - Provide dedicated transit lanes from SE 27th Street to SE 43rd Street Check Check

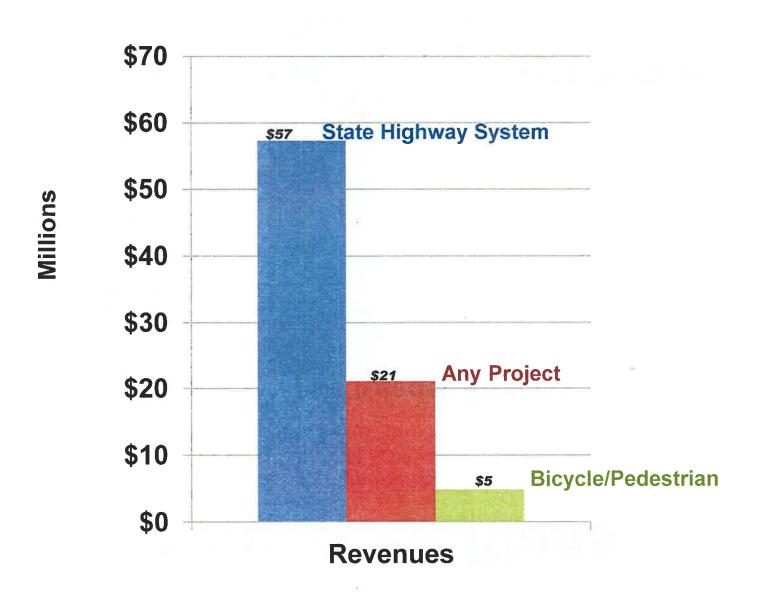
Project

			State Highway	Surface	Estimated Total	Evaluation Criteria		Benefit Cost ROI	Combined
	Year 2040 Long Range Transportation Plan Update - Adopted Needs Plan Projects	Ownership	System	Transportation Program	Cost	Score	Ranking by Category	Score	Score
	Roadway Projects	Ownership	Бузсен	rrogram	\$ 313,562,800	Jeore	category	300.0	
R-A	Archer Road – Widen to 4 lanes from Tower Road to SW 122 nd Street (MTPO boundary)	State	✓	✓	\$ 32,148,800	14.6	18	1.0	15.6
R-B	Hull Road – Two-lane extension from SW 38 th Terrace to SW 43 rd Street	City		✓	\$ 4,863,400	17.9	11	1.0	18.9
R-C	Intelligent Transportation Systems Program - Miscellaneous Intelligent Transportation Systems Projects	(see footnote #1)	✓	✓	\$ 10,000,000	9.6	30	0.0	9.6
R-D	NW 23 rd Avenue – Widen to 4 lanes from NW 58th Boulevard to NW 83 rd Street	County		✓	\$ 15,021,100	13.4	25	0.0	13.4
R-E	NW 23 rd Avenue – Widen to 4 lanes from NW 83rd Street to NW 98th Street	County		✓	\$ 15,197,500	13.4	26	5.0	18.4
R-F	NW 23 rd Avenue – Two-lane extension from NW 98 th Street to NW 122nd Street	County		✓	\$ 13,092,700	7.7	32	1.0	8.7
R-G	NW 23 rd Avenue – Two-lane extension from NW 122nd Street to NW 143 rd Street	County		✓	\$ 10,712,100	7.7	31	0.0	7.7
R-H	NW 34 th Street – Widen to 4 lanes from University Avenue to NW 16 th Avenue	State	✓	✓	\$ 12,164,000	16.7	14	5.0	21.7
R-I	NW 34 th Street – Widen to 4 lanes from NW 16 th Avenue to NW 39 th Avenue	State	✓	✓	\$ 12,364,900	13.7	22	3.0	16.7
R-J	NW 34 th Street – Widen to 4 lanes from NW 39 th Avenue to US 441	State	✓	✓	\$ 18,135,200	13.7	21	3.0	16.7
R-K	NW 76 th Boulevard – Two-lane extension from terminus to NW 83 rd Street Extension	County		✓	\$ 2,367,700	18.1	10	3.0	21.1
R-L	NW 83 rd Street – Two-lane extension from Newberry Road to NW 15 th Place	County		✓	\$ 3,306,200	20.9	5	3.0	23.9
R-M	NW 83 rd Street – Two-lane extension from NW 15 th Place to NW 23 rd Avenue	County		✓	\$ 10,410,300	16.7	4	3.0	19.7
R-N	NW 83 rd Street – Widen to 4 lanes from NW 23 rd Avenue to NW 39 th Avenue	County		✓	\$ 7,556,300	16.7	15	3.0	19.7
R-O	NW 83 rd Street – Two-lane extension from NW 39 th Avenue to Springhills Boulevard	County		✓	\$ 10,750,600	18.4	9	3.0	21.4
R-P	NW 91 st Street – Two-lane extension from terminus to Springhills Boulevard	County		✓	\$ 2,986,300	12.2	27	3.0	15.2
R-Q	NW 98 th Street – Two-lane extension from NW 39 th Avenue to Springhills Boulevard	County		✓	\$ 2,986,300	12.2	28	3.0	15.2
R-R	NW 122 nd Street – Two-lane extension from Newberry Road to NW 39 th Avenue	County		✓	\$ 16,893,800	17.9	12	1.0	18.9
R-S	Radio Road – Two-lane extension from SW 34 th Street to Hull Road	University		1	\$ 3,242,200	18.5	6	1.0	19.5
R-T	SE 6 th Street – New two-lane roadway from SE Depot Avenue to SE 4 th /5 th Avenue	City		✓	\$ 917,200	11.0	29	5.0	16.0
R-U	SE 21 st Street – Two-lane extension from SE 8 th Avenue to SE Hawthorne Road	City		✓	\$ 1,621,100	14.0	19	1.0	15.0
R-V	Springhills Boulevard – New two-lane roadway from NW 39th Avenue to NW 83 rd Street	County		✓	\$ 5,972,500	18.4	8	3.0	21.4
R-W	Springhills Connector – New two-lane roadway from Springhills Boulevard to Millhopper Road	County		✓	\$ 5,972,500	15.4	17	3.0	18.4
R-X	SW 20 th /SW 24 th Avenue – Widen to 4 lanes from SW 61 st Street to SW 62 nd Boulevard	County		✓	\$ 8,430,500	20.9	16	1.0	21.9
R-Y	SW 20 th Avenue – Widen to 4 lanes from SW 62 nd Boulevard to SW 43 rd Street	County		✓	\$ 10,642,000	13.7	23	3.0	16.7
R-Z	SW 23 rd Terrace Extension – Two-lane extension from Archer Road to Hull Road	University		✓	\$ 2,815,600	21.7	2	5.0	26.7
R-AA	SW 24 th Avenue – Two-lane extension from SW 40 th Boulevard to SW 43 rd Street	City		✓	\$ 3,668,800	18.4	7	0.0	18.4
R-BB	SW 47 th Avenue – Two-lane extension from SW 34 th Street to Williston Road	City		✓	\$ 3,242,200	17.0	13	1.0	18.0
R-CC	SW 62 nd Boulevard – Four-lane extension from Butler Plaza to SW 20 th Avenue	City		✓	\$ 27,000,000	22.0	υğ	3.0	25.0
R-DD	SW 62 nd Boulevard – Widen to 4 lanes from SW 20 th Avenue to Newberry Road	City		✓	\$ 18,400,000	20.9	3	3.0	23.9
R-EE	SW 63 rd Boulevard – Two-lane extension from Archer Road to SW 24 th Avenue	County		✓	\$ 14,590,100	14.0	20	3.0	17.0
R-FF	Williston Road – Widen to 4 lanes from SW 62 nd Avenue to I-75	State	✓	✓	\$ 6,090,900	13.4	24	1.0	14.4
R-GG	Resurfacing Program - Misceallaneous Roadway Maintenance Projects	State		✓	\$ 30,000,000	11.0	24	0.0	11.0
-					 				

Year 2040 Plans



Year 2040 Revenues



Eligible Project Lists-By Source of Funding

State Highway
System

Surface Transportation Program

Transportation Alternatives

Cost Feasible Plan Scenarios-Surface Transportation Program Funds

Road Capacity Projects (such as SW 62nd Boulevard)

Road Maintenance Projects (Resurfacing)

Transit Capital Facilities (Transit Centers, Park and Ride Facilities)

Transit Service Expansion (Purchase Buses)

Table 1 - State Highway System Funds Top Ranked Eligible Projects (Total Funds Available- \$57.3 Million)

Roadway

		Estimated	
Rank	Project Name/Description	Cost	Total Score
Rank	SW 20 th /SW 24 th Avenue – Widen to four lanes from SW 61 st	\$8.4	
1	Street to SW 62 nd Boulevard	million	21.9
	NW 34 th Street- Widen to four lanes from University Avenue to	\$12.2	
2	NW 16 th Avenue	million	21.7
	NW 34 th Street – Widen to 4 lanes from NW 16 th Avenue to NW	\$12.4	
3a	39 th Avenue	million	16.7
Ju	NW 34th Street – Widen to 4 lanes from NW 39th Avenue to US	\$18.1	
3b	441	million	16.7
- 50	Archer Road – Widen to 4 lanes from Tower Road to SW 122nd	\$32.1	
5	Street (MTPO boundary)	million	15.6

Transit

		Estimated	
Rank	Project Name/Description	Cost	Total Score
Kank	Trojoct	\$4.5	
1a	Five Points Transfer Station	million	20.9
14	Newberry Village Park & Ride (Newberry Road just east of Ft.	\$4.5	
1b	Clarke Blvd)	million	20.9
	Eastside Activity Center Park & Ride (SE 43rd St and	\$4.5	
3	Hawthorne Road)	million	14.3

Bicycle/Pedestrian

		Estimated	
Rank	Project Name/Description	Cost	Total Score
Tunn	Multimodal Emphasis Corridor on SR 26 from Gale Lemerand	\$6.0	
la	Drive to Waldo Road	million	25.0
-14	Archer Braid – Construct overpass of Hull Road / 34th Street	\$6.0	
1b	intersection	million	25.0
	Multimodal Emphasis Corridor on NW/SW 13th Street from	\$6.0	
3a	NW 33rd Avenue to Archer Road	million	20.9
	Multimodal Emphasis Corridor (Safety Study) on NE/SE Waldo	\$600,000	
3b	Road from SE 16th Avenue to NE 39th Avenue		20.9

Table 2 - Surface Transportation Program Funds Top Ranked Eligible Projects (Total Funds Available- \$21.1 Million)

1	R	12	ď	w	2	v

Koadw		Estimated	
Rank	Project Name/Description	Cost	Total Score
	SW 62nd Boulevard - Four-lane extension from Butler Plaza to	\$27.0	
1	SW 20th Avenue	million	25.0
	SW 62nd Boulevard – Widen to four lanes from SW 20th	\$18.4	
2a	Avenue to Newberry Road	million	23.9
	NW 83rd Street - Two-lane extension from NW 15th Place to	\$10.4	
2b	NW 23rd Avenue	million	23.9
	NW 83rd Street - Two-lane extension from Newberry Road to	\$3.3	
4	NW 15th Place	million	21.9
	SW 20th/SW 24th Avenue – Widen to four lanes from SW 61st	\$8.4	
5	Street to SW 62nd Boulevard	million	21.7

Transit

Transi		T division 1	
		Estimated	
Rank	Project Name/Description	Cost	Total Score
		\$6.2	
1	University of Florida Transit Center	million	25.0
		\$4.5	
2a	Five Points Transfer Station	million	20.9
		\$1.4	
2b	Extend regular transit service through Springhills	million*	20.9
		\$1.4	
2c	Extend regular transit service through Celebration Pointe	million*	20.9
	Newberry Village Park & Ride (Newberry Road just east of Ft.	\$4.5	
2d	Clarke Blvd)	million	20.9
		\$6.2	
2e	Santa Fe College Transit Center	million	20.9
		\$6.2	
2f	Oaks Mall Transit Center / Park & Ride Facility	million	20.9
	Transit Program - Miscellaneous transit facilities and amenities,	\$25.0	
2g	including bus purchases	million	20.9

^{*}Note – additional money will be needed for operating expenses

Bicycle/Pedestrian

		Estimated	
Rank	Project Name/Description	Cost	Total Score
	Multimodal Emphasis Corridor on SR 26 from Gale Lemerand	\$6.0	
1a	Drive to Waldo Road	million	25.0
	Archer Braid - Construct overpass of Hull Road / 34th Street	\$6.0	
1b	intersection	million	25.0
	Bivens Braid - Construct shared use path on SW 23rd Street	\$300,000	
3a	from SW 23rd Terrace to Archer Road		21.4
	SW 40th Blvd – Construct trail from SW 34th Street to Archer	\$822,000	
3b	Braid at SW 30th Avenue		21.4
	Multimodal Emphasis Corridor on NW/SW 13th Street from	\$6.0	
5a	NW 33rd Avenue to Archer Road	million	20.9
	Multimodal Emphasis Corridor on NW/SW 13th Street from	\$600,000	
5b	NW 33rd Avenue to Archer Road		20.9

Table 3 - Transportation Alternative Program Funds Top Ranked Eligible Projects (Total Funds Available- \$4.94 Million)

Bicycle/Pedestrian

		Estimated	
Rank	Project Name/Description	Cost	Total Score
Tunn	Multimodal Emphasis Corridor on SR 26 from Gale Lemerand	\$6.0	
1a	Drive to Waldo Road	million	25.0
	Archer Braid - Construct overpass of Hull Road / 34th Street	\$6.0	
1b	intersection	million	25.0
	Bivens Braid - Construct shared use path on SW 23rd Street from	\$300,000	
3a	SW 23rd Terrace to Archer Road		21.4
	SW 40th Blvd – Construct trail from SW 34th Street to Archer	\$822,000	
3b	Braid at SW 30th Avenue		21.4
	Multimodal Emphasis Corridor on NW/SW 13th Street from NW	\$6.0	
5a	33rd Avenue to Archer Road	million	20.9
	Multimodal Emphasis Corridor on NW/SW 13th Street from NW	\$600,000	
5b	33rd Avenue to Archer Road		20.9

Marlie Sanderson

From:

Kamal Latham [kamal@gainesvillechamber.com]

Sent:

Thursday, June 25, 2015 3:58 PM

To:

hutch@alachuacounty.us; cschestnut@alachuacounty.us; lpinkoson@alachuacounty.us;

KCornell@alachuacounty.us; byerly@alachuacounty.us; Edward Braddy;

warrenhk@cityofgainesville.org; carterce@cityofgainesville.org;

WellsRM@cityofgainesville.org; Todd Chase; GostonCE@cityofgainesville.org;

BuddHM@cityofgainesville.org

Cc:

Marlie Sanderson; Mike Escalante; Scott Koons; Susan Davenport; bharrington@parrish-

mccall. com; Adrian Taylor; Russ Blackburn; Iniblock@alachuacounty.us; Kamal Latham

Subject:

Chamber: Prioritize SW 62nd Blvd in MTPO Cost Feasible Plan

Attachments:

MTPO 2040 Cost Feasible Plan Position Statement_Gainesville Area Chamber of

Commerce June 2015.pdf

Dear MTPO Chair Hutchinson,

Thank you for your leadership.

The Gainesville Area Chamber of Commerce respectfully requests that the MTPO for the Gainesville Urbanized Area designate SW 62nd Boulevard Segments B and C as the top priority projects in the Year 2040 Long Range Transportation Cost Feasible Plan, which should also include transit and bicycle/pedestrian projects. The Chamber position statement is attached.

SW 62nd Boulevard is a community asset and vital to our region's transportation infrastructure. The four-lane extension and widening projects would enhance safety, serve to improve response times for first responders and facilitate economic development.

In addition, roadway, transit and bicycle/pedestrian projects that better connect the workforce to the workplace, consumers to commercial centers, and tourists to places of destination should be prioritized.

The Chamber values the MTPO's role in enhancing our multi-modal transportation infrastructure.

Thank you for your kind consideration.

Regards,

Kamal

Kamal I. Latham
Vice President for Public Policy
Gainesville Area Chamber of Commerce
(352) 378-2498 (Direct)
Kamal@GainesvilleChamber.com



Position Statement Gainesville Metropolitan Area Year 2040 Long Range Transportation Cost Feasible Plan

Vision: "Be the Global Hub of Talent, Innovation and Opportunity"

A safe, efficient, and convenient multi-modal transportation infrastructure facilitates regional economic development and enhances the local community.

The roadway network is the backbone of our regional transportation infrastructure, facilitating the flow of people, services, and goods, through a variety of modes, including a robust regional bus service. Having facilities for cycling and walking are also important to the community's health and overall quality of life.

As such, the Metropolitan Transportation Planning Organization (MTPO) for the Gainesville Urbanized Area should adopt a Year 2040 Long Range Transportation Cost Feasible Plan that includes the appropriate mix of roadway, transit and bicycle/pedestrian projects.

Specifically, the MTPO should designate SW 62nd Boulevard Segment B and Segment C as the top priority projects in the Cost Feasible Plan.*

- Segment B: Four-lane extension from Butler Plaza to SW 20th Avenue
- Segment C: Widen to four lanes from SW 20th Avenue to Newberry Road

These projects have long been part of the City's long range plan and their construction would improve safety, encourage economic development and would serve to improve response times for first responders within the Gainesville urbanized area.

In addition, MTPO should prioritize roadway, transit and bicycle/pedestrian projects that better connect the workforce to the workplace, consumers to commercial centers, and tourists to places of destination.



Gainesville-Alachua County Association of REALTORS®, Inc.

1750 NW 80th Boulevard * Gainesville, Florida 32606

Telephone: (352) 332-8850 * Fax: (352) 331-7911 E-mail: info@gacar.com * Website: www.GACAR.com

Position Statement

Gainesville Metropolitan Area Year 2040 Long Range Transportation Cost Feasible Plan

Gainesville-Alachua County Association of REALTORS (GACAR) supports a transportation plan that addresses the needs of all of the citizens of Alachua County. This Transportation Plan would improve upon and expand Public Transit in those areas where the needs are the greatest and where the strategic return on investment is most evident. The Transportation Plan should also require the implementation of a pavement management system that addresses the needs of all of the citizens of Alachua County and its municipalities.

As such, the Metropolitan Transportation Planning Organization (MTPO) for the Gainesville Urbanized Area should adopt a Year 2040 Long Range Transportation Cost Feasible Plan that addresses the most pressing needs while having the highest return on the investment. While the RTS systems continue to be improved the backlog of roadway repairs continues to grow. In 2014, Gainesville ranks no. 37 on Bicycling magazine's list of The Top 50 Bike-Friendly Cities, no. 12 on Bloomberg's list of Top 25 Bike-to-Work Cities, and no. 14 on FiveThirtyEight.com's list of top public transit cities. These awards in conjunction with a backlog of roadway repairs greater than \$400 million dollars signifies that the roads are in the greatest need of funding in our community.

The MTPO should designate all available funds for the Cost Feasible Plan to improving roadways. The \$57 million designated for State Highway Systems should be dedicated to the 34th Street projects first and then the Archer Road project. The \$21 million available for flexible projects should be designated for roadway repairs only. Specifically, the SW 62nd Boulevard Segment B and Segment C. These should be the top priority projects in the Cost Feasible Plan.

The estimated project times, available funding, and the current process that revisits the long range transportation plan every five years makes these projects a priority that meets the long term plan and immediate needs of our community. These projects have long been part of the City's long range plan and their construction would improve safety, encourage economic development and would serve to improve response times for first responders within the Gainesville urbanized area.

REALTORS live and work on these roads every day. Our profession relies on safe and efficient roadways.

COMMITTEES:

VETERANS' AFFAIRS

TRANSPORTATION & INFRASTRUCTURE

MEMBERSHIPS:

C F W F

Congress of the United States House of Representatives Washington, DC 20515

CORRINE BROWN

5th DISTRICT, FLORIDA

July 22, 2015

REPLY TO:

WASHINGTON OFFICE:

C) 2511 QV-(ILLIAN HOUSE OFFICE BUILDING WASHINGTON DC 20515 (2051223-015) FAX-3001-725-224

DISTRICT OFFICES:

100 EAST (AVCRESTIBLE) SUITE 200 SUCKSOTPULE FLORIDE 2222 (064) 354 1862 FLORIDE SUITE SUI

> 84-14-WH GARLAND AVE SCITE 114 (JRLAND) PLORIDA 12501 (407, 872-2201 RXX 13/01-877-578)

OLIVERY LE PLEME

The Honorable Robert "Hutch" Hutchinson Chairman Metropolitan Transportation Planning Organization 2009 NW 67th Place, Suite A Gainesville, FL 32653-1603

Dear Chairman and Board Members:

I am writing to express my strongest support for prioritizing completion of SW 62nd Boulevard. This project will provide improved access to vital employment and commercial centers, improve safety, help mitigate congestion, and enhance economic development initiatives for the entire region.

I have worked hard to bring important transportation projects to the City of Gainesville and Alachua County, and have been a longtime advocate for the 62nd Boulevard link. Working with Senator Nelson and local stakeholders, I secured direct federal funding for planning and construction and worked with the Florida Department of Transportation to complete Engineering and Design for the project.

Completion of this critical artery will improve congestion on Interstate 75, SW 34th Street, SW 20th Avenue, and other local streets. This connection will also provide an enhanced driving experience for local residents as well as additional and improved route options for first responders. Moreover, it provides additional multimodal transportation options and creates the first Transit Transfer Station and Park & Ride Lot for the community.

Completion of 62nd Boulevard will not only improve the regional transportation system and access to destinations of regional importance, but will bring much needed planning, engineering, and construction jobs to the region. For all these reason, I encourage the Gainesville Metropolitan Transportation Planning Organization to make this project its top priority.

Thank you for considering my views on this matter. The state, county, and city have been very proactive in developing a local transportation system that meets the needs of the community, and have worked together for many years in developing the 62nd Boulevard project. I pledge to continue to work with the state, county, and city to ensure that they receive all the federal funding necessary to complete this important project.

Sincerely,

Corrine Brown

Member of Congress

CC: MPTO Board Members



July 22, 2015

Commissioner Robert "Hutch" Hutchison Chair of the Metropolitan Transportation Planning Organization 12 Southeast 1st Street Gainesville, Florida 32601

Subject: SW 62nd Boulevard Connector

Dear Commissioner Hutchinson:

North Florida Regional Healthcare supports the City of Gainesville's SW 62nd Boulevard Connector project. This needed and impressive project has been developed through partnerships between public and private interests.

The SW 62nd Boulevard Connector projector will support North Florida Regional Healthcare's goal of improving access to state-of-the-art healthcare services for local residents as well as those in our surrounding communities and throughout the state by expanding the roadway network and alleviating congestion on the transportation system. This project will enhance transportation route and mode choice, reduce travel times and facilitate mobility, service delivery and emergency response while also providing expanded transportation choices to employees and the general public.

North Florida Regional Healthcare respectfully requests your favorable consideration of the SW 62nd Boulevard Connector project.

Sincerely,

Brian T. Cook

President/Chief Executive Officer



CITY OF GAINESVILLE

Office of the City Commission

July 27, 2015

Marlie Sanderson Director of Transportation Planning North Florida Regional Planning Council 2009 NW 67th Place Gainesville. FL 32653-1603

Dear Mr. Sanderson,

In order to better serve the citizens of the City of Gainesville, I respectfully request that the MTPO designate SW 62nd Boulevard Segment B, four-land extension from Butler Plaza to SW 20th Avenue, and Segment C, widen to four lanes from SW 20th Avenue to Newberry Road, as the top priority project in the Metropolitan Planning Organization 2040 Long Range Transportation Cost Feasible Plan. Review of the project details, descriptions and assessments of the project have clearly defined the benefits this project offers to community stakeholders.

As you know, the SW 62nd Boulevard Connector project is proposed as a four-lane highway with dedicated transit, bicycle and pedestrian facilities that will provide critical multimodal transportation for the movement of people and goods through the Gainesville Metropolitan Area by connecting high density residential areas to high density employment, education and health/medical centers.

The SW 62nd Boulevard Connector will also alleviate congestion on the Federal Highway System by providing a bypass to the I-75 corridor for local travel that makes up approximately 16.8% of the current traffic traveling between SR 24 and SAR 26 inter changes and will improve response times for first responders within the Gainesville urbanized area.

I have met with the Department of Transportation in Washington, D.C. and the State of Florida Secretary of Transportation and have garnered their support of this unique public-private partnership which will continue to advance the City's transportation initiates.

If I can answer any questions or expound on this subject, please do not hesitate to contact my office.

Sincerely.

Craig Carter

City Commissioner, District 3



SCHEDULED 2015 MTPO AND COMMITTEE MEETING DATES AND TIMES

PLEASE NOTE: All of the dates and times shown in this table are subject to being changed during the year.

MTPO MEETING MONTH	TAC [At 2:00 p.m.] CAC [At 7:00 p.m.]	B/PAB [At 7:00 p.m.]	MTPO MEETING
FEBRUARY	January 21	January 22	February 2 at 3:00 p.m.
APRIL	April 1 <i>TAC @ NCFRPC</i>	April 2	April 13 at 3:00 p.m.
JUNE	May 20	May 21	June 1 at 3:00 p.m.
AUGUST	July 22	July 23	August 3 at 3:00 p.m.
OCTOBER	September 23 <i>TAC @ NCFRPC</i>	September 24	October 5 at 5:00 p.m. October 26 at 5:00 p.m.
DECEMBER	December 2 TAC @ NCFRPC	December 3	December 14 at 3:00 p.m.

Note, unless otherwise scheduled:

- 1. Shaded boxes indicate the months that we may be able to cancel MTPO meetings if agenda items do not require a
- corresponding Advisory Committee meeting may also be cancelled;
 TAC meetings are conducted at the Gainesville Regional Utilities (GRU) Administration general purpose meeting room;
- 3. CAC meetings are conducted in the Grace Knight conference room of the County Administration Building; and
- 4. MTPO meetings are conducted at the Jack Durrance Auditorium of the County Administration Building unless noted.



Use the QR Reader App on your smart phone to visit our website!

Metropolitan Transportation Planning Organization for the Gainesville Urbanized Area

2009 NW 67th Place, Gainesville, FL 32653