

Serving Alachua

Bradford • Columbia

Dixie • Gilchrist • Hamilton

Lafayette • Levy • Madison

Suwannee • Taylor • Union Counties

2009 NW 67th Place, Gainesville, FL 32653-1603 • 352.955.2200

May 4, 2022

TO:

Technical Advisory Committee Working Group

FROM:

Scott R. Koons, AICP, Executive Director

SUBJECT:

Meeting Announcement and Agenda

On May 11, 2022, the Technical Advisory Committee Working Group will meet at 2:00 p.m. in the Regional Transit System Administration Building, Room 5213, 34 SE 13th Road, Gainesville, Florida.

PLEASE NOTE - FACE MASKS ARE ENCOURAGED TO BE WORN AT ALL TIMES DURING THE MEETINGS.

STAFF RECOMMENDATION

I. Introductions (if needed)*

Page #1

II. Approval of Meeting Agenda

APPROVE AGENDA

Page #3

III. List of Priority Projects -

Consolidated Project List Development

DEVELOP DRAFT LIST

At its June 2021 meeting, the Technical Advisory Committee discussed development of a consolidated list of priority projects for the next year.



Serving Alachua
Bradford • Columbia
Dixie • Gilchrist • Hamilton
Lafayette • Levy • Madison
Suwannee • Taylor • Union Counties

2009 NW 67th Place, Gainesville, FL 32653-1603 • 352.955.2200

May 4, 2022

TO:

Technical Advisory Committee Working Group

FROM:

Scott R. Koons, AICP, Executive Director

SUBJECT:

List of Priority Projects - Consolidated Project List Development

STAFF RECOMMENDATION

Develop draft consolidated list of priority projects.

BACKGROUND

At its April 6, 2022 meeting, the Technical Advisory Committee referred development of draft consolidated list of priority projects to a Working Group. Attached, as Exhibit 1, is a first draft for consolidating priorities. Current tables are still batched together in the following sequence:

- Bicycle-Pedestrian Priorities [Boxed funds that address mode choice and Vision Zero; place-holding for Bicycle-Pedestrian Master Plan priorities];
- Transit Priorities [Boxed funds that address mode choice and transit dependency; Transit Development Plan priorities];
- Other Arterials Priorities [federal and state fund-eligible projects to be funded at the Florida Department of Transportation's discretion]; and
- Strategic Intermodal System Priorities [Strategic Intermodal System projects the Florida Department of Transportation will fund].

Also attached, as Exhibit 2, is an excerpt of the current priorities tables and maps. Below is the link to the current List of Priority Projects.

http://ncfrpc.org/mtpo/publications/LOPP/2021/LOPP21b.pdf

Attachments

ě

EXHIBIT 1

Table 1A Bicycle/Pedestrian Priorities Gainesville Metropolitan Area Fiscal Years 2023-24 to 2027-28

Number	Project	Location	Description
1	Americans with Disabilities Act Modifications	AT: Gainesville Metropolitan Areawide	Modifications to Deficient Sidewalks, Ramps and Transit Stops
		FM: SW 34 Street [SR 121]	Add Midblock Pedestrian-Actuated
2	Archer Road [SR 24]	TO: SW 16 Avenue [SR 226]	Crossings
3	Williston Road [SR 331] @ Downtown Connector Rail-Trail	FM: SE 4 Street TO: SE 12 Avenue	1. Conduct a speed zone study on from SE 12th Avenue south to SE 4th Street to determine the feasibility of extending the 35 mile per hour speed zone to include the Downtown Connector Rail-Trail crossing; 2. Conduct a pedestrian signal analysis at the Downtown Connector Rail-Trail crossing; 3. Conduct a line-of-sight analysis of the curve; 4. Increase visibility of both motorists and trail users; and 5. Analyze options for traffic calming at the crossing. [22,500 AADT]
	Tall Irall	FM: Gainesville High School	
4	Glen Springs Braid	TO: NW 34 Street [SR 121]	Construct Bicycle/Pedestrian Trail
	Gainesville Regional	FM: Depot Park	ests tool see at Hook at
5	Utilities Right-Of-Way	TO: Williston Road [SR 331]	Construct Bicycle/Pedestrian Trail
		FM: State Road 222	Construct 8-Foot Multiuse Path on
6	NE 27 Avenue	TO: State Road 26 FM: Sweetwater Wetlands	North Side of Roadway
7	Williston Road [SR 331]	Park TO: Gainesville-Hawthorne Rail/Trail Connector	Construct Bicycle/Pedestrian Trail
0	SE 8 Avenue	FM: Williston Road [SR 331] TO: Hawthorne Road [SR 20]	Construct Sidewalk
8	JE O AVEITUE	FM: Newberry Road [SR 26]	Construct Sidewalk
9	NW 143 Street	TO: NW 39 Avenue [SR 222]	Complete Sidewalk Network
	NW 6 Street Rail/Trail	FM: NW 16 Avenue	Extend the Rail/Trail North to
10	Extension	TO: NW 39 Avenue [SR 222]	NW 39 Avenue
11	SE 43 Street	FM: Hawthorne Road TO: University Avenue	Pedestrian Modifications
- 44	JL TJ JUCCU	FM: SW 87 Way	- Cacstrair Floarications
12	SW 24 Avenue	TO: SW 77 Street	Construct Multi-Use Path
13	NW 45 Avenue	FM: NW 34 Street TO: NW 24 Boulevard	Construct Multi-Use Path - Preliminary Engineering funding

Table 1A (Continued) Bicycle/Pedestrian Priorities Gainesville Metropolitan Area Fiscal Years 2023-24 to 2027-28

Number	Project	Location	Description
		FM: La Chua Trail Entrance	
14	Gainesville-Hawthorne Trail	TO: Depot Park	Resurface Trail
12.22	Downtown Connector Rail-		Construct Grade-Separated
15	Trail Crossing	AT: Williston Road [SR 331]	Crossing
16	Hull Bood	AT: SW 34 Street for 1913	Construct Grade-Separated
16	Hull Road	AT: SW 34 Street [SR 121] FM: SW 24 Avenue	Crossing Construct sidewalks to fill sidewalk
17	SW 43 Street	TO: SW 20 Avenue	gaps
	SW 45 Street	FM: NW 88 Street	Construct sidewalk to fill sidewalk
18	NW 23 Avenue	TO: Interstate 75 Bridge	gap on south side
	IVV 25 AVCINC	FM: Tower Road	gap on south side
19	Archer Braid Trail	TO: Interstate 75 Bridge	Construct Multi-Use Path
	Allered Braid Trail	FM: NW 7th Avenue	Construct Bicycle/Pedestrian
20	NW 20th Street	TO: NW 8th Avenue	Facility
21	NE 39 Avenue	AT: NE 28 Drive	Install Midblock Crossing
			Implement 2021 City of
			Gainesville-funded HDR corridor
		1	study recommendations -
			Widen Sidewalks
		Segment 1	Additional Landscaping
		FM: NW 22 Street	Additional Raised Medians
		TO: NW 12 Street	Narrow General Purpose Lanes
			Construct Cycle Track
			Widen Sidewalks
		Segment 2	Additional Landscaping
		FM: NW 12 Street	Additional Raised Medians
		TO: NW 6 Street	Narrower Vehicle Lanes
			Construct Cycle Track
		1	Narrower Vehicle Lanes
		1	Some Areas -
		Segment 3	Widen Sidewalks
		FM: NW 6 Street	Additional Landscaping
22	W University Avenue [SR 26]	TO: NE 3 Street	Additional Raised Medians

Table 1A (Continued) Bicycle/Pedestrian Priorities Gainesville Metropolitan Area Fiscal Years 2023-24 to 2027-28

Number	Project	Location	Description
			Implement 2021 City of Gainesville-funded HDR corridor study recommendations -
		Segment 4 FM: SW 9 Avenue TO: W University Avenue	More Areas with Medians Widen Medians Narrower Vehicle Lanes
23	W 13 Street [U.S. HWY 441]	Segment 5 FM: W University Avenue TO: NW 5 Avenue	More Areas with Medians Widen Medians Narrower Vehicle Lanes
24	SW 13 Street [U.S. HWY 441]	AT: Archer Road [SR 24]	Removal of Sliplanes
25	SW 13 Street [U.S. HWY 441]	FM: Museum Drive TO: Inner Road	Construct Offstreet Bike Path
26	SW 13 Street [U.S. HWY 441]	FM: Inner Road TO: W University Avenue	Construct Offstreet Bike Path

Table 1B Transit Priorities Gainesville Metropolitan Area Fiscal Years 2023-24 to 2027-28

Number	Project	Location	Description
27 Funded Annually	Block Grant- Public Transit Operating	RTS Systemwide	Operating Assistance [Funded annually by State]*
28 Partially Funded	Capital Equipment- purchase of rolling stock	RTS Systemwide	Replace and expand bus fleet as needed to preserve fleet age and support existing and planned service improvement as identified in the RTS ten-year TDP
29	Route Modifications - Concurrent with University of Florida Transportation and Parking Strategic Plan implementation	RTS Systemwide	 Realign Routes 10, 28, 34, 36 and 75; and Realign Routes 25A, 29, 33, 36, 38, 46, 120, 122, 125, 127
30	Expand existing service - Extend Microtransit Service Development	RTS Systemwide	Continuation of service development for the existing microtransit service
31	Implement new transit service - Mobility-on-Demand	RTS Systemwide	Expand current microtransit service to seven proposed Mobility-on-Demand zones
32	Express Bus Service	FM: Haile Plantation TO: University of Florida FM: Duck Pond Area TO: University of Florida FM: Tower Road Area TO: University of Florida	Implement University of Florida Transportation and Parking Strategic Plan-proposed express services.
<i>32</i>	Capital Infrastructure and Technology Modifications- Queue Jumps;	TO. Oniversity of Florida	 Queue Jumps and Transit Signal Priority to facilitate reliable travel times for proposed Bus Rapid Transit-Lite Route as well as University of Florida services and local bus routes Technology Projects for fare collection, enhancing real time service information, cell phone app based systems to support mobility-
33	Transit Signal Priority and Technology Projects	RTS Systemwide	on-demand and more robust data collection, and scheduling systems

Table 1B (Continued) Transit Priorities Gainesville Metropolitan Area Fiscal Years 2023-24 to 2027-28

Number	Project	Location	Description
34	Expand existing service - Frequency and Span-of-Service	RTS Systemwide	 Increase frequencies of Routes 6, 15, 21, 43 and 75; and Extend hours of service for Routes 6, 15, 43, 75 and 600 series
35	Americans with Disabilities Act Modifications	RTS Systemwide	Implement TDP Financial Plan Americans with Disabilities Act modifications
36	Recurring Facilities Upgrades	RTS Systemwide	Implement TDP Financial Plan to address Federal state-of-good-repair requirements
37	Technology Projects – Recurring	RTS Systemwide	Implement TDP Financial Plan to maintain/upgrade technology
38	RTS Bus Stop Amenities	RTS Systemwide	Purchase and install bus shelters bicycle racks, etc.
39	East Side Transfer Station	AT: Eastside Gainesville	Planning, design, engineering and construction of a multimodal transportation center [site not determined]
40	Implement new transit service - Bus Rapid Transit Light	RTS Systemwide	Transportation System Management alternative implementation is phased in two parts. The system relies on queue jumps and transit signal priority technology to ensure reliable travel times

Table 1C Other Arterial Construction/Right-Of-Way Priorities Gainesville Metropolitan Area Fiscal Years 2023-24 to 2027-28

Number	Project	Location	Description
41*	NW 83 Street	FM: NW 23 Avenue TO: NW 39 Avenue	Widen to 4 lanes/2 dedicated transit lanes
42	NW 23 Avenue	FM: NW 59 Terrace TO: NW 83 Street	New Construction 3 lane Complete Street/replace 2 lane rural section
43	SW 62 Boulevard	FM: SW 20 Avenue TO: Clark Butler Boulevard	Widen to 4 lanes, with bridge with dedicated transit lanes; median included
44	NW 98 Street	FM: Newberry Road [SR 26] TO: NW 39 Avenue	New construction 4 lanes/ replace a 2 lane rural section
45	NW 8 Avenue (SR 20)	FM: NW 6 Street (SR 20) TO: Main Street (SR 20)	Two Lane reduction/Complete Streets
46*	Ft. Clark Boulevard	FM: Newberry Road [SR 26] TO: NW 23 Avenue	Widen to 4 lanes plus 2 dedicated transit lanes
47	SW 20 Avenue	FM: SW 62 Boulevard TO: SW 34th Street	New construction 4 lanes/ replace a 2 lane rural section with replacement of current bridge due to deficiency with bridge that spans over SW 38th Terrace
48	NW 23 Avenue	FM: NW 83 Street TO: Ft. Clark Boulevard	New construction 4 lanes/ replace a 2 lane rural section, including bridge over I-75 + Transit Pre-emption Provisions
49	SW 62 Boulevard	FM: Newberry Road [SR 26] TO: SW 20 Avenue	Widen to 4 lanes, with dedicated transit lanes; median included

^{*} Does not include local funding for right-of-way and dedicated transit lane construction

Table 1D Strategic Intermodal System Priorities Gainesville Metropolitan Area Fiscal Years 2023-24 to 2027-28

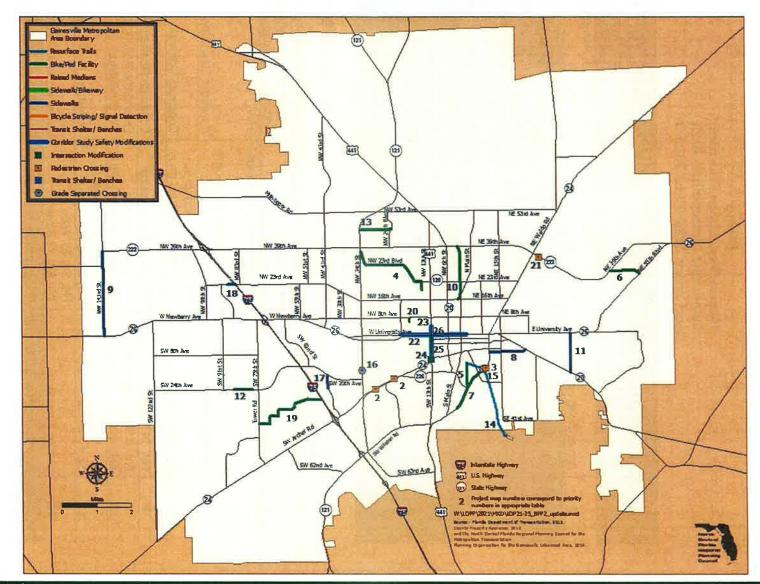
Number	Project	Location	Description
50*	Interstate 75	FM: Marion Countyline TO: Williston Road [SR 121]	Managed Lanes
51*	Interstate 75	FM: Williston Road [SR 121] TO: NW 39 Avenue [SR 222]	Managed Lanes
52*	Interstate 75	FM: NW 39 Avenue [SR 222] TO: US Highway 441	Managed Lanes
53`	Interstate 75	AT: Williston Road [SR 121]	Interchange Modification

t:\mike\tip\priorities\lop2227\prelim_priorities_lopp22.docx

^{*}Managed Lane Study underway
`Right-of-Way funding programmed

List of Priority Projects Fiscal Years 2022-23 to 2026-27

Illustration II
Bicycle/Pedestrian Priorities
Fiscal Years 2022-23 to 2026-27



A. Bicycle/Pedestrian Priorities

Table 1
Bicycle/Pedestrian Priorities
Gainesville Metropolitan Area
Fiscal Years 2022-23 to 2026-27

Number	Project	Location	Description
1	Americans with Disabilities Act Modifications	AT: Gainesville Metropolitan Areawide	Modifications to Deficient Sidewalks, Ramps and Transit Stops
2	Archer Road [SR 24]	FM: SW 34 Street [SR 121] TO: SW 16 Avenue [SR 226]	Add Midblock Pedestrian-Actuated Crossings
3	Williston Road [SR 331] @ Downtown Connector Rail-Trail	FM: SE 4 Street TO: SE 12 Avenue	1. Conduct a speed zone study on from SE 12th Avenue south to SE 4th Street to determine the feasibility of extending the 35 mile per hour speed zone to include the Downtown Connector Rail-Trail crossing; 2. Conduct a pedestrian signal analysis at the Downtown Connector Rail-Trail crossing; 3. Conduct a line-of-sight analysis of the curve; 4. Increase visibility of both motorists and trail users; and 5. Analyze options for traffic calming at the crossing. [22,500 AADT]
4	Glen Springs Braid	FM: Gainesville High School TO: NW 34 Street [SR 121]	Construct Bicycle/Pedestrian Trail
5	Gainesville Regional Utilities Right-Of-Way	FM: Depot Park TO: Williston Road [SR 331]	Construct Bicycle/Pedestrian Trail
6	NE 27 Avenue	FM: State Road 222 TO: State Road 26	Construct 8-Foot Multiuse Path on North Side of Roadway
7	Williston Road [SR 331]	FM: Sweetwater Wetlands Park TO: Gainesville-Hawthorne Rail/Trail Connector	Construct Bicycle/Pedestrian Trail
8	SE 8 Avenue	FM: Williston Road [SR 331] TO: Hawthorne Road [SR 20]	Construct Sidewalk
9	NW 143 Street	FM: Newberry Road [SR 26] TO: NW 39 Avenue [SR 222]	Complete Sidewalk Network
10	NW 6 Street Rail/Trail Extension	FM: NW 16 Avenue TO: NW 39 Avenue [SR 222]	Extend the Rail/Trail North to NW 39 Avenue
11	SE 43 Street	FM: Hawthorne Road TO: University Avenue	Pedestrian Modifications
12	SW 24 Avenue	FM: SW 87 Way TO: SW 77 Street	Construct Multi-Use Path
13	NW 45 Avenue	FM: NW 34 Street TO: NW 24 Boulevard	Construct Multi-Use Path - Preliminary Engineering funding

Table 1 (Continued) Bicycle/Pedestrian Priorities Gainesville Metropolitan Area Fiscal Years 2022-23 to 2026-27

Number	Project	Location	Description
		FM: La Chua Trail Entrance	
14	Gainesville-Hawthorne Trail	TO: Depot Park	Resurface Trail
-	Downtown Connector Rail-		Construct Grade-Separated
15	Trail Crossing	AT: Williston Road [SR 331]	Crossing
			Construct Grade-Separated
16	Hull Road	AT: SW 34 Street [SR 121]	Crossing
		FM: SW 24 Avenue	Construct sidewalks to fill sidewalk
17	SW 43 Street	TO: SW 20 Avenue	gaps
		FM: NW 88 Street	Construct sidewalk to fill sidewalk
18	NW 23 Avenue	TO: Interstate 75 Bridge	gap on south side
		FM: Tower Road	
19	Archer Braid Trail	TO: Interstate 75 Bridge	Construct Multi-Use Path
-		FM: NW 7th Avenue	Construct Bicycle/Pedestrian
20	NW 20th Street	TO: NW 8th Avenue	Facility
			2 7 Va
21	NE 39 Avenue	AT: NE 28 Drive	Install Midblock Crossing
			Implement 2021 City of
			Gainesville-funded HDR corridor
			study recommendations -
			Widen Sidewalks
		Segment 1	Additional Landscaping
		FM: NW 22 Street	Additional Raised Medians
		TO: NW 12 Street	Narrow General Purpose Lanes
			Complement Cords Typels
			Construct Cycle Track Widen Sidewalks
		G 2	
		Segment 2	Additional Landscaping Additional Raised Medians
		FM: NW 12 Street	Narrower Vehicle Lanes
		TO: NW 6 Street	Narrower vehicle Lailes
			Construct Cycle Track
			Narrower Vehicle Lanes
			Some Areas -
		Segment 3	Widen Sidewalks
		FM: NW 6 Street	Additional Landscaping
22	W. University Avenue [CD 36]		Additional Raised Medians
22	W University Avenue [SR 26]	I TO. NE 3 Street	Additional Naised Medians

Table 1 (Continued) Bicycle/Pedestrian Priorities Gainesville Metropolitan Area Fiscal Years 2022-23 to 2026-27

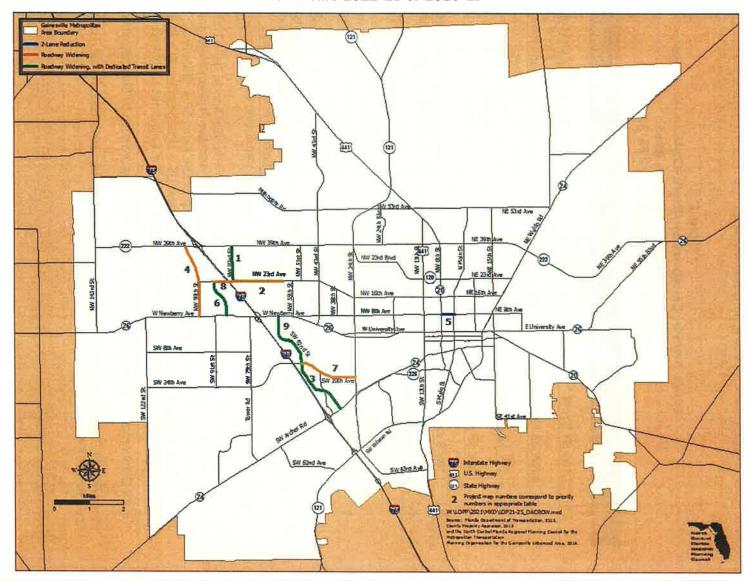
Number	Project	Location	Description
			Implement 2021 City of Gainesville-funded HDR corridor study recommendations -
		Segment 4 FM: SW 9 Avenue TO: W University Avenue	More Areas with Medians Widen Medians Narrower Vehicle Lanes
23	W 13 Street [U.S. HWY 441]	Segment 5 FM: W University Avenue TO: NW 5 Avenue	More Areas with Medians Widen Medians Narrower Vehicle Lanes
24	SW 13 Street [U.S. HWY 441]	AT: Archer Road [SR 24]	Removal of Sliplanes
25	SW 13 Street [U.S. HWY 441]	FM: Museum Drive TO: Inner Road	Construct Offstreet Bike Path
26	SW 13 Street [U.S. HWY 441]	FM: Inner Road TO: W University Avenue	Construct Offstreet Bike Path

Notes: Projects in shaded text are partially funded, as shown in the Transportation Improvement Program. Project components in *italics* have been completed.

ADA = Americans with Disabilities Act of 1990; AADT = Average Annual Daily Traffic; E = East; FM = From; HWY = Highway; NW = Northwest; RTS = Regional Transit System; SR = State Road; SW = Southwest; UF = University of Florida; U.S. = United States; W = West

Initial Transportation Alternatives Program Priorities were developed by a Technical Advisory Committee and Bicycle/Pedestrian Advisory Board.

Illustration III
Other Arterial Construction / Right-Of-Way Priorities
Fiscal Years 2022-23 to 2026-27



B. Other Arterial Construction/ Right-Of-Way Priorities

Table 2 Other Arterial Construction/Right-Of-Way Priorities Gainesville Metropolitan Area Fiscal Years 2022-23 to 2026-27

Number	Project	Location	Description
1*	NW 83 Street	FM: NW 23 Avenue TO: NW 39 Avenue	Widen to 4 lanes/2 dedicated transit lanes
2	NW 23 Avenue	FM: NW 59 Terrace TO: NW 83 Street	New Construction 3 lane Complete Street/replace 2 lane rural section
3	SW 62 Boulevard	FM: SW 20 Avenue TO: Clark Butler Boulevard	Widen to 4 lanes, with bridge with dedicated transit lanes; median included
4	NW 98 Street	FM: Newberry Road [SR 26] TO: NW 39 Avenue	New construction 4 lanes/ replace a 2 lane rural section
5	NW 8 Avenue (SR 20)	FM: NW 6 Street (SR 20) TO: Main Street (SR 20)	Two Lane reduction/Complete Streets
6*	Ft. Clark Boulevard	FM: Newberry Road [SR 26] TO: NW 23 Avenue	Widen to 4 lanes plus 2 dedicated transit lanes
7	SW 20 Avenue	FM: SW 62 Boulevard TO: SW 34th Street	New construction 4 lanes/ replace a 2 lane rural section with replacement of current bridge due to deficiency with bridge that spans over SW 38th Terrace
8	NW 23 Avenue	FM: NW 83 Street TO: Ft. Clark Boulevard	New construction 4 lanes/ replace a 2 lane rural section, including bridge over I-75 + Transit Pre-emption Provisions
9	SW 62 Boulevard	FM: Newberry Road [SR 26] TO: SW 20 Avenue	Widen to 4 lanes, with dedicated transit lanes; median included

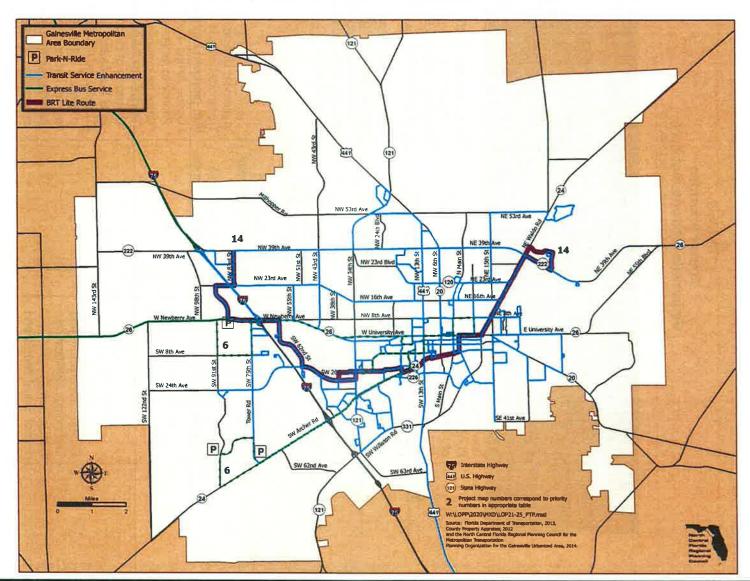
^{*} Does not include local funding for right-of-way and dedicated transit lane construction

@ = at; ADA = Americans with Disabilities Act of 1990; AADT = Average Annual Daily Traffic; E = East; FM = From; HWY = Highway; I = Interstate; NW = Northwest; PD&E = Project Design and Environment Study; RTS = Regional Transit System; SIB = State Infrastructure Bank; SR = State Road; SW = Southwest; TDP = Transit Development Plan; UF = University of Florida; US = United States; W = West MTPO = Metropolitan Transportation Planning Organization for the Gainesville Urbanized Area

Other Arterial/Right-of-Way Priorities are derived from the Year 2045 Long-Range Transportation Plan Cost Feasible Plan.

^{*} Block Grant program is an annual formula program with funds provided by State legislation.

Illustration IV
Transit Priorities
Fiscal Years 2022-23 to 2026-27



C. Transit Priorities

Table 3 Transit Priorities Gainesville Metropolitan Area Fiscal Years 2022-23 to 2026-27

Number	Project	Location	Description
1		· · · · · · · · · · · · · · · · · · ·	· 国际公共和国的联系的基础的基础。实现代表的
Funded Annually	Block Grant- Public Transit Operating	RTS Systemwide	Operating Assistance [Funded
Admidany	Operating	K13 Systemwide	annually by State]* Replace and expand bus fleet as
2 Partially Funded	Capital Equipment- purchase of rolling stock	RTS Systemwide	needed to preserve fleet age and support existing and planned service improvement as identified in the RTS ten-year TDP
3	Route Modifications - Concurrent with University of Florida Transportation and Parking Strategic Plan implementation	RTS Systemwide	 Realign Routes 10, 28, 34, 36 and 75; and Realign Routes 25A, 29, 33, 36, 38, 46, 120, 122, 125, 127
	Expand existing service -	K13 Systemwide	30, 40, 120, 122, 123, 127
4	Extend Microtransit Service Development	RTS Systemwide	Continuation of service development for the existing microtransit service
5	Implement new transit service - Mobility-on-Demand	RTS Systemwide	Expand current microtransit service to seven proposed Mobility-on-Demand zones
		FM: Haile Plantation	
		TO: University of Florida	
		FM: Duck Pond Area TO: University of Florida	Tanahan ant Mai anaka 6 Elasida
	1	FM: Tower Road Area	Implement University of Florida Transportation and Parking Strategic
6	Express Bus Service	TO: University of Florida	Plan-proposed express services.
	Capital Infrastructure and		 Queue Jumps and Transit Signal Priority to facilitate reliable travel times for proposed Bus Rapid Transit-Lite Route as well as University of Florida services and local bus routes Technology Projects for fare collection, enhancing real time
	Technology Modifications- Queue Jumps; Transit Signal Priority and		service information, cell phone app based systems to support mobility- on-demand and more robust data
7	Technology Projects	RTS Systemwide	collection, and scheduling systems

Table 3 (Continued) Transit Priorities Gainesville Metropolitan Area Fiscal Years 2022-23 to 2026-27

Number	Project	Location	Description
8	Expand existing service - Frequency and Span-of-Service	RTS Systemwide	 Increase frequencies of Routes 6, 15, 21, 43 and 75; and Extend hours of service for Routes 6, 15, 43, 75 and 600 series
9	Americans with Disabilities Act Modifications	RTS Systemwide	Implement TDP Financial Plan Americans with Disabilities Act modifications
10	Recurring Facilities Upgrades	RTS Systemwide	Implement TDP Financial Plan to address Federal state-of-good-repair requirements
11	Technology Projects – Recurring	RTS Systemwide	Implement TDP Financial Plan to maintain/upgrade technology
12	RTS Bus Stop Amenities	RTS Systemwide	Purchase and install bus shelters bicycle racks, etc.
13	East Side Transfer Station	AT: Eastside Gainesville	Planning, design, engineering and construction of a multimodal transportation center [site not determined]
14	Implement new transit service - Bus Rapid Transit Light	RTS Systemwide	Transportation System Management alternative implementation is phased in two parts. The system relies on queue jumps and transit signal priority technology to ensure reliable travel times

Note: Projects in shaded text are partially funded, as shown in the Transportation Improvement Program.

@ = at; ADA = Americans with Disabilities Act of 1990; I = Interstate PD&E = Project Design and Environment Study; RTS = Regional Transit System; SIB = State Infrastructure Bank; SR = State Road; TDP = Transit Development Plan; UF = University of Florida; US = United States MTPO = Metropolitan Transportation Planning Organization for the Gainesville Urbanized Area

Initial Public Transportation Priorities were developed by Regional Transit System staff, based on the Regional Transit System Transit Development Plan. Appendix D includes the Transit Development Plan project descriptions.

^{*} Block Grant program is an annual formula program with funds provided by State legislation.