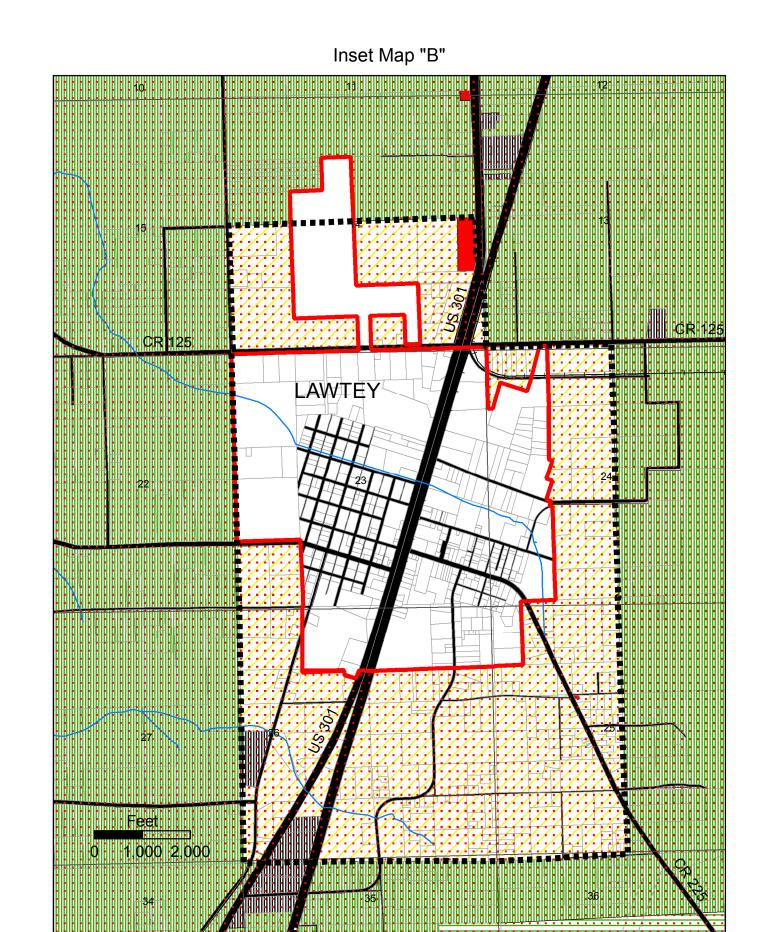
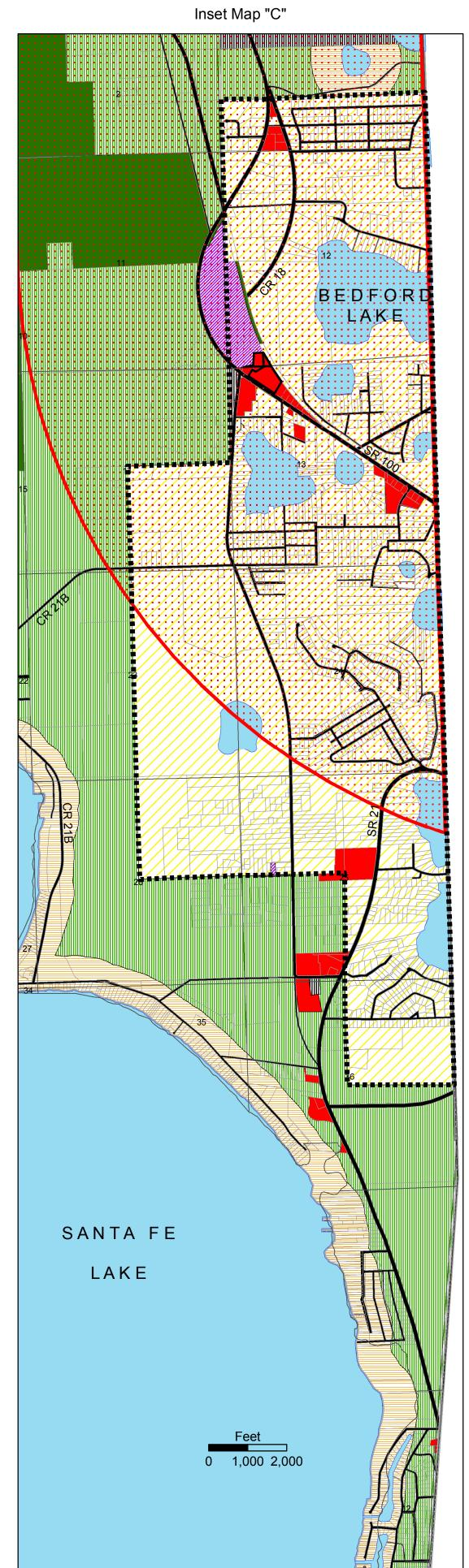
Bradford County

Future Land Use Plan Map 2029







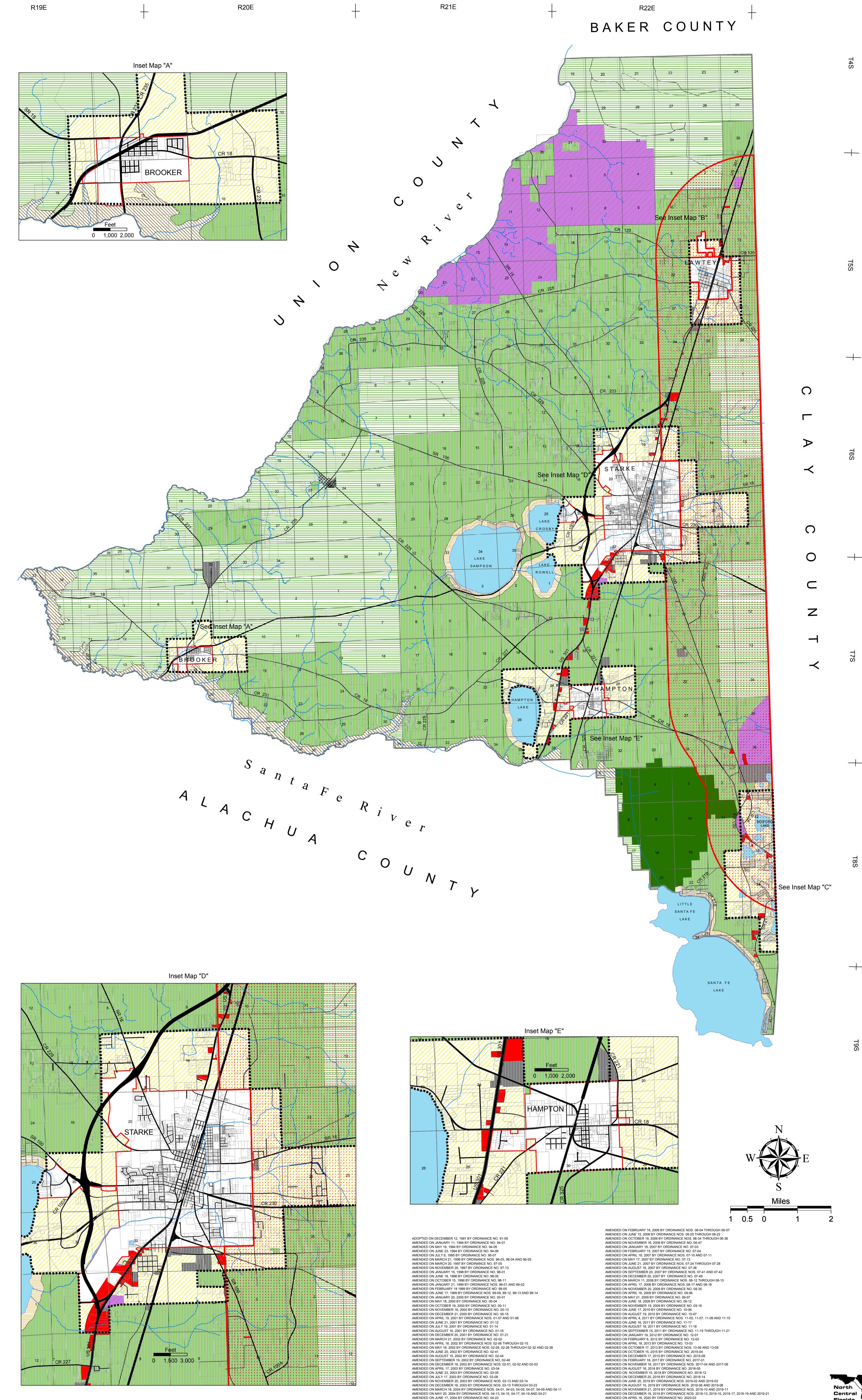
— River or Stream

W:\FLUM_ZN\Bradford\BRFU50.mxd

* Except as provided in Policy 1.2.2 of the County's Comprehensive Plan.

** 2 Units/acre unless served by central water and sewer which will permit up to 20 units per acre.

---- Railroad



AMENDED ON APRIL 16, 2020 BY ORDINANCE NO. 2020-03

AMENDED ON APRIL 21, 2022 BY ORDINANCE NO. 2022-05

AMENDED ON MAY 19, 2022 BY ORDINANCE NO. 2022-08

AMENDED ON FEBRUARY 18, 2021 BY ORDINANCE NO. 2021-01 AMENDED ON APRIL 15, 2021 BY ORDINANCE NOS. 2021-03 AND 2021-06 AMENDED ON JUNE 17, 2021 BY ORDINANCE NOS. 2021-10 AND 2021-12

AMENDED ON JULY 15, 2021 BY ORDINANCE NOS. 2021-14 AND 2021-16

AMENDED ON SEPTEMBER 16, 2021 BY ORDINANCE NO. 2021-20

AMENDED ON SEPTEMBER 23, 2004 BY ORDINANCE NOS. 04-26, 04-28, 04-30 AND 04-32

AMENDED ON JULY 21, 2005 BY ORDINANCE NOS. 05-08, 05-10, 05-12, 05-14, 05-16 AND 05-18

AMENDED ON OCTOBER 21, 2004 BY ORDINANCE NO. 04-36 AMENDED ON NOVEMBER 16, 2004 BY ORDINANCE NO. 04-37

AMENDED ON DECEMBER 16, 2004 BY ORDINANCE NO. 04-40

AMENDED ON JANUARY 20, 2005 BY ORDINANCE NO. 05-02

AMENDED ON DECEMBER 15, 2005 BY ORDINANCE NO. 05-27